Noise Exposure Map Update

Pursuant to Title 14 of the Code of Federal Regulations Part 150

Dane County Regional Airport

HMMH Report No. 312360 December 2022

Prepared for:



Dane County Regional Airport 4000 International Lane Madison, WI 53704



This page intentionally left blank.

Noise Exposure Map Update

Pursuant to Title 14 of the Code of Federal Regulations Part 150

Dane County Regional Airport

HMMH Report No. 312360 December 2022

Prepared for:

Dane County Regional Airport 4000 International Lane Madison, WI 53704

Prepared by:

Timothy Middleton Julia Nagy Brandon Robinette Scott McIntosh Gene Reindel Paul Krusell



HMMH 700 District Avenue, Suite 800 Burlington, MA 01803 T 781.229.0707 F 781.229.7939

In association with: Mead & Hunt The Jones Payne Group This page intentionally left blank.

Executive Summary

Dane County is committed to being a good neighbor and a responsible operator of the Dane County Regional Airport (MSN). As the Airport proprietor, Dane County is updating the Noise Compatibility Plan in accordance with the Federal Aviation Administration's (FAA's) process codified under Title 14 of the Code of Federal Regulations Part 150 (14 CFR Part 150 or Part 150). Dane County has participated in the Part 150 program at MSN since the early 1990s.

A Part 150 Study is a voluntary, federally funded and federally supervised formal process for airport operators to address aircraft noise in terms of land use compatibility. A Part 150 Study includes the following two principal elements:

- The Noise Exposure Map (NEM) element describes the airport layout and operation, aircraftrelated noise exposure, land uses in the airport environs, and the resulting noise/land use compatibility. Part 150 requires that the documentation address aircraft operations during two time periods: the year of submission and a forecast year at least five years following the year of submission.
- The **Noise Compatibility Program** (NCP) element describes the actions the airport proprietor recommends to address existing and future land use incompatibilities with aircraft operations.

The Part 150 Study is similarly divided into two phases:

- **Phase 1** focuses on the development and submittal of the NEM to the FAA for acceptance as being completed in accordance with 14 CFR Part 150, and
- **Phase 2** determines the Airport-recommended measures to minimize incompatible land uses from aircraft operations with the development and submittal of the NCP.

This document includes all Phase 1 NEM documentation required for acceptance by the FAA. Dane County completed the original Part 150 Study for MSN in 1991. The FAA accepted the NEM in 1992 and provided a Record of Approval for the airport-recommended NCP measures in 1993.

This document presents the results of the NEM element of the ongoing Part 150 Study update including quantifying noise exposure from aircraft operations, assessing compatibility of land uses near the Airport, and evaluating the existing NCP measures to determine their continued effectiveness in reducing noncompatible land uses. This NEM assesses aircraft noise exposure resulting from the existing condition (2022) and a five-year forecast condition (2027). The Part 150 Study is part of the broader effort to address noise exposure resulting from MSN aircraft operations; it covers a study area that includes MSN and adjacent communities in Dane County.



Noise Exposure Maps

The 2022 and 2027 noise exposure contours are presented below in Figure ES-1 and Figure ES-2 and in Chapter 6 of this document.¹ The resulting land use compatibility analysis is summarized in Table ES-1 and Table ES-2, including the population and housing units within the 65 decibel (dB) contour and noise sensitive parcels. The land use analysis shows that 1,250 residential units and three noise-sensitive parcels (one education, one day care, and one place of worship) are potentially incompatible with noise from MSN aircraft operations in the 2027 forecast condition.² The FAA considers all land uses compatible with aircraft noise less than 65 dB in terms of the Day-Night Average Sound Level (DNL) metric.

Table ES-1. Existing (2022) and Forecast (2027) Land Use Compatibility Source: HMMH, 2022

			Pc	opulation	Census 20	20		Housing	g Units	
Contour	Area (A	Area (Acres)		Total		atible ¹	То	tal	Compatible ¹	
Interval	2022	2027	2022	2027	2022	2022 2027		2027	2022	2027
65-70 DNL	1,070.54	1,823.31	503	2,424	0	276	225	1,227	0	151
70-75 DNL	534.13	935.53	12	57	0	0	3	23	0	0
>75 DNL	626.02	971.30	0	0	0	0	0	0	0	0
			515	2,481	0	276	228	1,250	0	151
¹ Land use deemed compatible due to Dane County acquisition of avigation easements.										

Table ES-2. Existing (2022) and Forecast (2027) Noise Sensitive Sites Source: HMMH, 2022

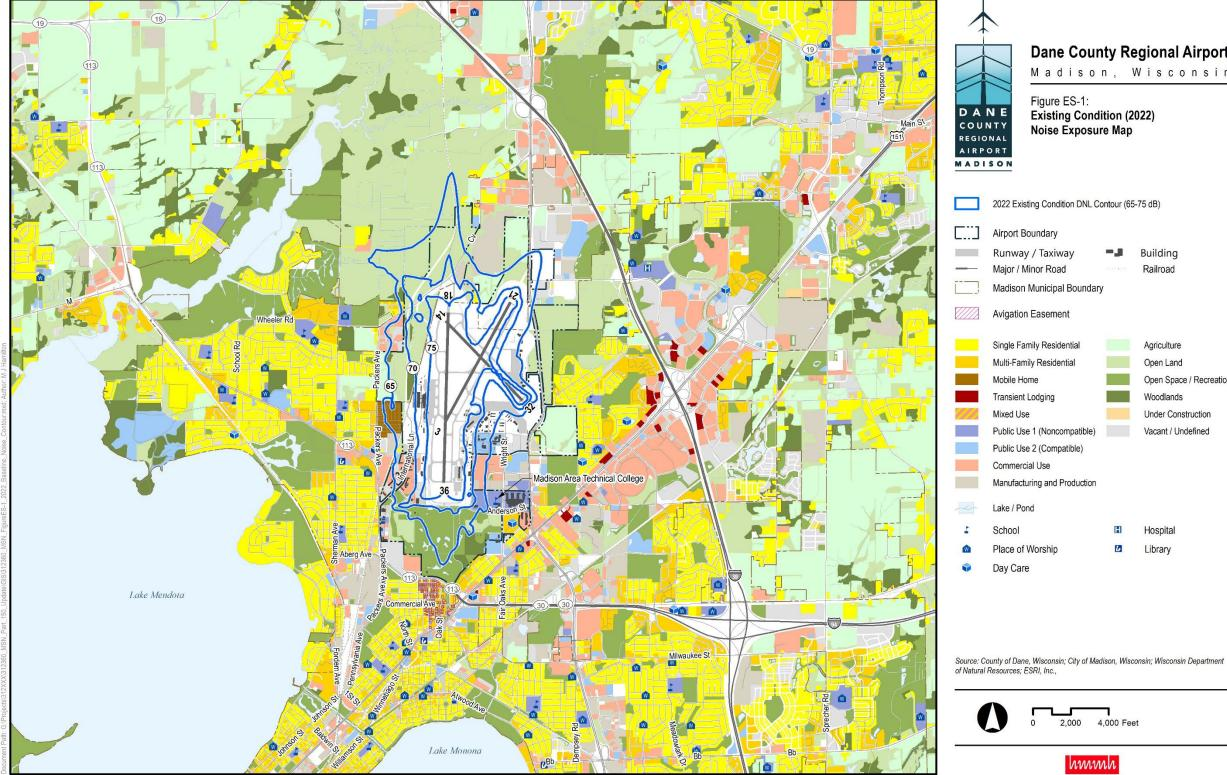
Contour	Sch	ools		e of ship	Day	Care	Transient Lodging	
Interval	2022	2027	2022	2027	2022	2027	2022	2027
65-70 DNL	0	0	0	1	0	1	0	1
70-75 DNL	1	1	0	0	0	0	0	0
>75 DNL	0	0	0	0	0	0	0	0
Total	1	1	0 1		0	1	0	1

² Noise sensitive parcels identified in the 2027 NEM include Claudi's Kids Inc-Day Care Center, Ridgeway Church, Spence Motel and Madison Area Technical College.



¹ Large-scale versions of these figures showing the Official Noise Exposure Maps can be found in the back pocket of this document in print.

Figure ES-1. Existing Condition (2022) Noise Exposure Map







Dane County Regional Airport

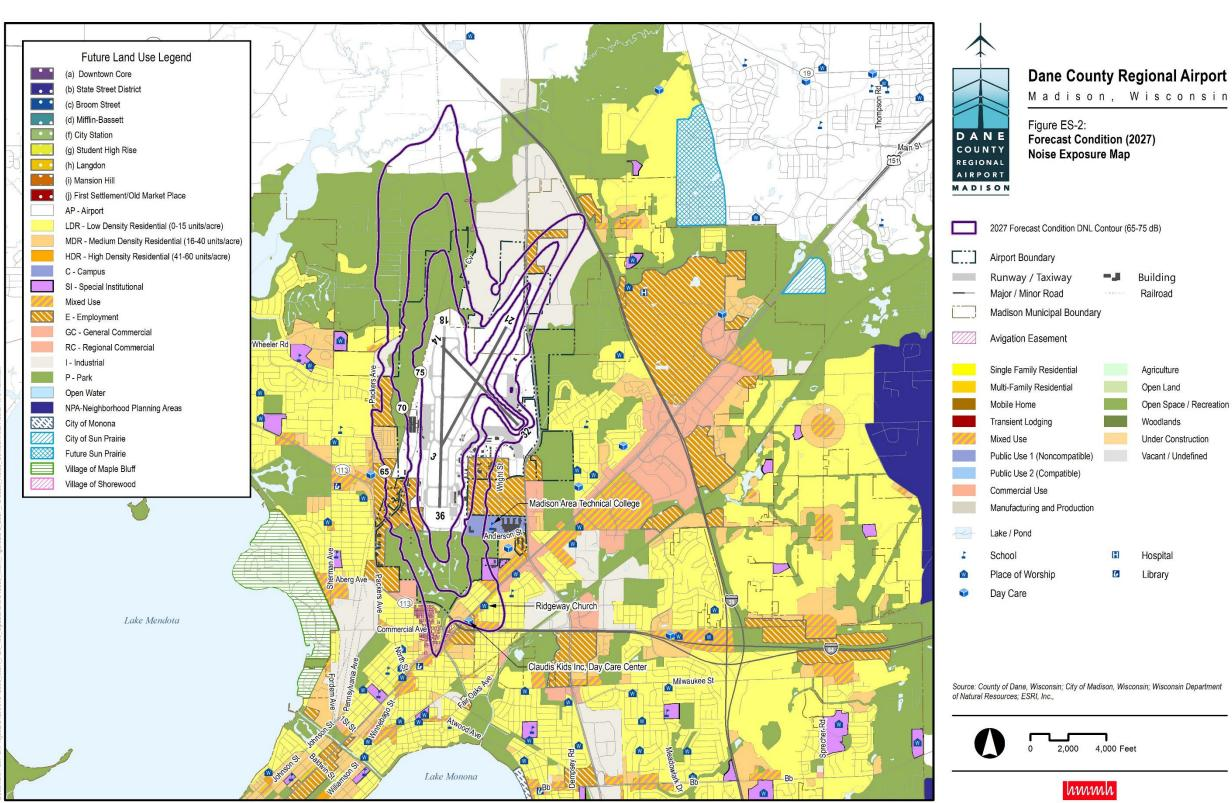
Madison, Wisconsin

Airport Boundary		
Runway / Taxiway	-,1	Building
Major / Minor Road	1.101.000	Railroad
Madison Municipal Boundary	(
Avigation Easement		
Single Family Residential		Agriculture
Julti-Family Residential		Open Land
Nobile Home		Open Space / Recreation
Fransient Lodging		Woodlands
Aixed Use		Under Construction
Public Use 1 (Noncompatible)		Vacant / Undefined
Public Use 2 (Compatible)		
Commercial Use		
Manufacturing and Production		
.ake / Pond		
School		Hospital
Place of Worship	Ŀ	Library
Day Care		

This page intentionally left blank.



Figure ES-2. Future Conditions (2027) Noise Exposure Map



hmmh

This page intentionally left blank.



Sponsor's Certification

Dane County has completed a comprehensive *Noise Exposure Map Update* in accordance with Title 14 of the Code of Federal Regulations Part 150 for Dane County Regional Airport. *This is to certify the following:*

- 1. The 2022 and 2027 Noise Exposure Maps for the Dane County Regional Airport and the associated documentation that Dane County submitted in this volume to the Federal Aviation Administration under Title 14 CFR Part 150, Subpart B, Section 150.21, are true and complete, under penalty of 18 U.S.C. 1001.
- 2. The "Existing Condition (2022) Noise Exposure Map" (Figure 61 from Chapter 6) accurately represents conditions for calendar year 2022.
- The "Future Condition (2027) Noise Exposure Map" (Figure 62 from Chapter 6) accurately
 represents forecast conditions for calendar year 2027 in conformance with the Federal Aviation
 Administration Terminal Area Forecast.
- 4. Pursuant to Title 14 CFR Part 150, Subpart B, Section 150.21(b), all interested parties have been afforded adequate opportunity to submit their views, data, and comments concerning the correctness and adequacy of the draft noise exposure maps, the descriptions of forecast aircraft operations, and the proposed NCP amendments.

The operations at Dane County Regional Airport are hereby certified to be consistent with the fleet mix, forecast operational levels, and flight procedures depicted for 2022 and 2027 within this document. Further information regarding development of the fleet mix, forecast, and procedures can be found in Chapter 5, "Development of Noise Exposure Contours," and Appendix C.

DANE COUNTY REGIONAL AIRPORT

imber

By: Title: Date: Airport Name: Airport Owner/Operator: Address: Kimberly Jones Airport Director December 27, 2022 Dane County Regional Airport Dane County, Wisconsin 4000 International Lane, Madison, WI 53704



This page intentionally left blank



FAA Checklist

The FAA produced Advisory Circular 150/5020, "Airport Noise and Land Use Compatibility Planning," that includes a checklist for FAA's use in reviewing NEM submissions. The FAA prefers that the Part 150 documentation include a copy of the checklist with appropriate page numbers or other references and pertinent notes and comments to assist in the document's review, as presented in the table below.

Table ES-3. Part 150 Noise Exposure Map Checklist

Source: FAA/APP, Washington, DC, March 1989; revised June 2005; reviewed for currency 12/2007

PROGRAM REQUIREMENT	YES	NO	SUPPORTING PAGES/REVIEW COMMENTS
I. Submitting and Identifying The NEM:			
A. Submission is properly identified:			
1. 14 C.F.R. Part 150 NEM?	Х		NEM Update
2. NEM and NCP together?		X	This document is the NEM Update. An NCP update will be prepared and submitted as a separate document, after acceptance of the NEM by the FAA. Sponsor Certification, page xi.
 Revision to NEMs FAA previously determined to be in compliance with Part 150 	Х		Cover Letter, Chapter 6, page 6-1.
B. Airport and Airport Operator's name are identified?	Х		Sponsor Certification, page xi.
C. NCP is transmitted by airport operator's dated cover letter, describing it as a Part 150 submittal and requesting appropriate FAA determination?	Х		Cover letter will be included as part of the official FAA submittal.
II. Consultation: [150.21(b), A150.105(a)]			
A. Is there a narrative description of the consultation accomplished, including opportunities for public review and comment during map development?	Х		Chapter 7, page 7-1, Appendix D-1 and D-2– Stakeholder Engagement.
B. Identification of consulted parties:		•	
1. Are the consulted parties identified?	Х		Chapter 7, Section 1.3, Section 7.1, Appendix D-1 and D-2 – Stakeholder Engagement.
2. Do they include all those required by 150.21(b) and A150.105(a)?	Х		Chapter 7, Section 1.3.3, Section 7.1, and Appendix D-1 and D-2 – Stakeholder Engagement.
3. Agencies in 2., above, correspond to those indicated on the NEM?	Х		Agencies identified on the NEM participated as part of the Technical Advisory Committee (TAC), Section 7.1.
C. Does the documentation include the airport operator's certification, and evidence to support it, that interested persons have been afforded adequate opportunity to submit their views, data, and comments during map development and in accordance with 150.21(b)?	X		Certification language is provided on page xi. Information on the consultation process is provided in Chapter 7 and Appendix D-1 and D-2 – Stakeholder Engagement.
D. Does the document indicate whether written comments were received during consultation and, if there were comments, that they are on file with the FAA regional airports division manager?	Х		One Public Open House and three TAC presentations were held. Chapter 7.2 lists the public meetings. The Final NEM will provide copies of the comments, which by submission of this

PROGRAM REQUIREMENT	YES	NO	SUPPORTING PAGES/REVIEW COMMENTS
			document we be on file with the FAA's Regional Airports Division Manager.
III. General Requirements: [150.21]		•	
A. Are there two maps, each clearly labeled on the face with year (existing condition year and one that is at least 5			Figure 6-1 (page 6-3) presents the 2022 Map with existing conditions.
years into the future)?			Figure 6-2 (page 6-5) presents the 2027 Map with 5-year conditions.
			Existing Condition (2022) Noise Exposure Map (Figure 6-1, page 6-3), Future Condition (2027) Noise Exposure Map (Figure 6-2, page 6-5).
B. Map currency:			
 Does the year on the face of the existing condition map graphic match the year on the airport operator's NEM submittal letter? 	X		See cover letter and Figures 6-1 (page 6-3) and 6-2 (page 6-5) in the back pocket of this document in print. The official submittal to the FAA will be made under a cover letter that meets Part 150 requirements. Existing Condition (2022) Noise Exposure Map (Figure 6-1, page 6-3).
2. Is the forecast year map based on reasonable forecasts and other planning assumptions and is it for at least the fifth calendar year after the year of submission?	x		See cover letter and certification language on page xi. Future Condition (2027) Noise Exposure Map (Figure 6-2, page 6-5).
3. If the answer to 1 and 2 above is no, the airport operator must verify in writing that data in the documentation are representative of existing condition and at least 5 years' forecast conditions as of the date of submission?	N/A		
C. If the NEM and NCP are submitted together:	N/A		
 Has the airport operator indicated whether the forecast year map is based on either forecast conditions without the program or forecast conditions if the program is implemented? 	x		The existing and forecast year NEMs include the current implementation of the NCP. See Chapter 4.
 If the forecast year map is based on program implementation: 	N/A		Prior Program Measures as currently implemented have been included.
a. Are the specific program measures that are reflected on the map identified?	N/A		Prior Program Measures as currently implemented have been included.
 b. Does the documentation specifically describe how these measures affect land use compatibilities depicted on the map? 	N/A		
 If the forecast year NEM does not model program implementation, the airport operator must either submit a revised forecast NEM showing program implementation conditions [B150.3(b), 150.35(f)] or the sponsor must demonstrate the adopted forecast year NEM with approved NCP measures would not change by plus/minus 1.5 DNL? (150.21(d)) 	N/A		The 2027 Forecast map includes the NCP as currently implemented. See Chapter 4.
IV. Map Scale, Graphics, And Data Requirements: [A150.101, A1	50.103,	A150.1	105, 15 <mark>0.21(a)]</mark>
 A. Are the maps of sufficient scale to be clear and readable (they must not be less than 1" to 2,000'), and is the scale indicated on the maps? (Note (1) if the submittal uses separate graphics to depict flight tracks and/or noise monitoring sites, these must be of the same scale, because they are part of the documentation 	X		The "Existing Condition (2022) Noise Exposure Map" (Figure 6-1) and "Future Condition (2027) Noise Exposure Map" (Figure 6-2) are provided at the scale of 1" to 2,000' in pockets near the rear of this document, as permitted by FAA.

PROGRAM REQUIREMENT	YES	NO	SUPPORTING PAGES/REVIEW COMMENTS
required for NEMs.) (Note (2) supplemental graphics that are not required by the regulation do not need to be at the 1" to 2,000' scale)			
B. Is the quality of the graphics such that required information is clear and readable? (Refer to C. through G., below, for specific graphic depictions that must be clear and readable)	x		The "Existing Condition (2022) Noise Exposure Map" (Figure 6-1) and "Future Condition (2027) Noise Exposure Map" (Figure 6-2) are presented at 1" to 2,000' in pockets near the rear of this document, as permitted by FAA.
C. Depiction of the airport and its environs:			
 Is the following graphically depicted to scale on both the existing condition and forecast year maps? 		-	
a. Airport boundaries	Х		Existing Condition (2022) Noise Exposure Map (Figure 6-1, page 6-3), Future Condition (2027) Noise Exposure Map (Figure 6-2, page 6-5).
b. Runway configurations with runway end numbers	Х		Existing Condition (2022) Noise Exposure Map (Figure 6-1, page 6-3), Future Condition (2027) Noise Exposure Map (Figure 6-2, page 6-5).
2. Does the depiction of the off-airport data include?			
a. A land use base map depicting streets and other identifiable geographic features	Х		Land uses on the NEMs, streets and other features are shown over the entire mapped area. Land use coverage is shown in Figure 3-1. Existing Condition (2022) Noise Exposure Map (Figure 6-1, page 6-3), Future Condition (2027) Noise Exposure Map (Figure 6-2, page 6-5).
b. The area within the DNL 65 dB (or beyond, at local discretion)	Х		Existing Condition (2022) Noise Exposure Map (Figure 6-1, page 6-3), Future Condition (2027) Noise Exposure Map (Figure 6-2, page 6-5).
c. Clear delineation of geographic boundaries and the names of all jurisdictions with planning and land use control authority within the DNL 65 dB (or beyond, at local discretion)	X		As noted directly on the map portion of the NEM figures (which extends in both cases well beyond 65 dB DNL contour), the mapped area is within the jurisdictional boundaries of the Dane County, the City of Madison, and the Township of Burke. Existing Condition (2022) Noise Exposure Map (Figure 6-1, page 6-3), Future Condition (2027) Noise Exposure Map (Figure 6-2, page 6-5).
D. 1. Continuous contours for at least the DNL 65, 70, and 75 dB?	Х		Existing Condition (2022) Noise Exposure Map (Figure 6-1, page 6-3), Future Condition (2027) Noise Exposure Map (Figure 6-2, page 6-5).
2. Has the local land use jurisdiction(s) adopted a lower local standard and if so, has the sponsor depicted this on the NEMs?		Х	
3. Based on current airport and operational data for the existing condition year NEM, and forecast data representative of the selected year for the forecast NEM?	Х		Existing Condition (2022) Noise Exposure Map (Figure 6-1, page 6-3), Future Condition (2027) Noise Exposure Map (Figure 6-2, page 6-5).
E. Flight tracks for the existing condition and forecast year timeframes (these may be on supplemental graphics which must use the same land use base map and scale as the existing condition and forecast year NEM), which are numbered to correspond to accompanying narrative?	X		Section 5.6 (page 5-14), and see Figure 5-4 (page 5-25, Figure 5-5 (page 5-27, and Figure 5-6 (page 5-29).



PRO	GRAM REQUIREMENT	YES	NO	SUPPORTING PAGES/REVIEW COMMENTS
F.	Locations of any noise monitoring sites (these may be on supplemental graphics which must use the same land use base map and scale as the official NEMs)		Х	There are no noise monitoring sites at MSN.
G.	Noncompatible land use identification:			
	 Are noncompatible land uses within at least the DNL 65 dB noise contour depicted on the map graphics? 	Х		No noncompatible land use is located within the DNL 65 dB contour. Existing Condition (2022) Noise Exposure Map (Figure 6-1, page 6-3), Future Condition (2027) Noise Exposure Map (Figure 6-2, page 6-5).
	2. Are noise sensitive public buildings and historic properties identified? (Note: If none are within the depicted NEM noise contours, this should be stated in the accompanying narrative text.)	Х		No noncompatible noise sensitive sites are located within the DNL 65 dB contour. Existing Condition (2022) Noise Exposure Map (Figure 6-1, page 6-3), Future Condition (2027) Noise Exposure Map (Figure 6-2, page 6-5).
	3. Are the noncompatible uses and noise sensitive public buildings readily identifiable and explained on the map legend?	Х		Existing Condition (2022) Noise Exposure Map (Figure 6-1, page 6-3), Future Condition (2027) Noise Exposure Map (Figure 6-2, page 6-5)
	4. Are compatible land uses, which would normally be considered noncompatible, explained in the accompanying narrative?	N/A		There is no noncompatible land use within the DNL 65 dB contour that would normally be considered noncompatible.
V. Na	rrative Support Of Map Data: [150.21(a), A150.1, A150.101,	A150.10	3]	
A.	1. Are the technical data and data sources on which the NEMs are based adequately described in the narrative?	Х		See Chapter 5, page 5-1.
	2. Are the underlying technical data and planning assumptions reasonable?	Х		The Technical Advisory Committee (including FAA) carefully vetted all assumptions. Section 7.1, page 7-1, and Appendix D-1.
В.	Calculation of Noise Contours:			
	1. Is the methodology indicated?	Х		As discussed in Chapter 5, the DNL contours
	a. Is it FAA approved?	Х		contained in these NEMs were prepared using the most recent release of the FAA's AEDT available at
	b. Was the same model used for both maps? (Note: The same model also must be used for NCP submittals associated with NEM determinations already issued by FAA where the NCP is submitted later, unless the airport sponsor submits a combined NEM/NCP submittal as a replacement, in which case the model used must be the most recent version at the time the update was started.)	X		the time the NEMs were prepared, i.e., "Version 3b."
	c. Has AEE approval been obtained for use of a model other than those that have previous blanket FAA approval?	Х		Non-Standard Modeling request was submitted to the FAA, approvals are pending their review.
	2. Correct use of noise models:			
	a. Does the documentation indicate, or is there evidence, the airport operator (or its consultant) has adjusted or calibrated FAA-approved noise models or substituted one aircraft type for another that was not included on the FAA's pre-approved list of aircraft substitutions?	X		Appendix C



PROGRAM REQUIREMENT	YES	NO	SUPPORTING PAGES/REVIEW COMMENTS
b. If so, does this have written approval from AEE, and is that written approval included in the submitted document?	Х		Appendix C
3. If noise monitoring was used, does the narrative indicate that Part 150 guidelines were followed?		Х	
4. For noise contours below DNL 65 dB, does the supporting documentation include an explanation of local reasons? (Note: A narrative explanation, including evidence the local jurisdiction(s) have adopted a noise level less than DNL 65 dB as sensitive for the local community(ies), and including a table or other depiction of the differences from the Federal table, is highly desirable but not specifically required by the rule. However, if the airport sponsor submits NCP measures within the locally significant noise contour, an explanation must be included if it wants the FAA to consider the measure(s) for approval for purposes of eligibility for Federal aid.)		X	
C. Noncompatible Land Use Information:			
 Does the narrative (or map graphics) give estimates of the number of people residing in each of the contours (DNL 65, 70 and 75, at a minimum) for both the existing condition and forecast year maps? 	х		Table 6-1 (page 6-10) and Table 6-2 (page 6-10).
Does the documentation indicate whether the airport operator used Table 1 of Part 150?	х		Chapter 1, page 1-1.
a. If a local variation to table 1 was used:			
(1) Does the narrative clearly indicate which adjustments were made and the local reasons for doing so?		Х	Not applicable; no local variation was used.
(2) Does the narrative include the airport operator's complete substitution for table 1?		Х	Not applicable; no local variation was used.
3. Does the narrative include information on self- generated or ambient noise where compatible or noncompatible land use identifications consider non-airport and non- aircraft noise sources?		х	There is no noncompatible land use within the DNL 65 dB contour.
4. Where normally noncompatible land uses are not depicted as such on the NEMs, does the narrative satisfactorily explain why, with reference to the specific geographic areas?		х	Not Applicable
5. Does the narrative describe how forecast aircraft operations, forecast airport layout changes, and forecast land use changes will affect land use compatibility in the future?	Х		Section 5.1, page 5-1.
VI. Map Certifications: [150.21(b), 150.21(e)] ³			
A. Has the operator certified in writing that interested persons have been afforded adequate opportunity to submit views, data, and comments concerning the correctness and adequacy of the draft maps and forecasts?	Х		Sponsor Certification, page xi.

³ Sponsor Certification occurs after the Public Comment Period and upon submittal of the Final NEM to the FAA.

PROGRAM REQUIREMENT	YES	NO	SUPPORTING PAGES/REVIEW COMMENTS
B. Has the operator certified in writing that each map and description of consultation and opportunity for public comment are true and complete under penalty of 18 U.S.C. § 1001?	Х		Sponsor Certification, page xi.

Acronyms

Acronym	Definition
ACIONYI	Air Carrier
ADA	Americans with Disabilities Act
ADO	Airports District Office
AEDT	Aviation Environmental Design Tool
AEE	Office of Environment and Energy
ANP	Aircraft Noise and Performance
ASNA	Aviation Safety and Noise Abatement Act of 1979
AT	Air Taxi
ATCT	Airport Traffic Control Tower
CFR	Code of Federal Regulations
dB	Decibel (A-weighted unless otherwise stated)
DNL	Day-Night Average Sound Level
EIS	Environmental Impact Study
FAA	Federal Aviation Administration
FAA	Foreign Trade Zone
GA	General Aviation
НММН	Harris Miller Miller & Hanson Inc.
	International Civil Aviation Organization
ML MSL	Military Mean Sea Level
-	
MSN NA	Dane County Regional Airport Noise Abatement
NCP	Noise Compatibility Program
NEM	Noise Exposure Map
NEPA	National Environmental Policy Act of 1969
NLR	Noise Level Reduction
NOP	National Offload Program
NPIAS	National Plan of Integrated Airport Systems
OPSNET	Operations Network
Part 150	Title 14 of the Code of Federal Regulations Part 150 "Airport Noise Compatibility Planning"
PM	Program Management
ROA	Record of Approval
SEL	Sound Exposure Level
SLUCM	Standard Land Use Coding Manual
SWIM	System Wide Information Management
TAC	Technical Advisory Committee
TAF	Terminal Area Forecast
USAF	United States Air Force
USGS	United States Geological Survey
WBOA	Wisconsin Bureau of Aeronautics
WIANG	Wisconsin Air National Guard
WIARNG	Wisconsin Army National Guard

This page intentionally left blank



Contents

Exec	utive Summary	v
Noise	Exposure Maps	vi
Spon	sor's Certification	xi
FAA (Checklist	xiii
Acro	nyms	xix
1	Introduction to Noise Compatibility Planning	1-1
1.1	Part 150 Process	
1.1.1	Noise Exposure Map	
1.1.2	Noise Compatibility Program	
1.2	Dane County Regional Airport Part 150 Study	
1.2.1	History of Noise Compatibility Planning at Dane County Regional Airport	
1.3	Roles and Responsibilities	
1.3.1	Wisconsin Bureau of Aeronautics	
1.3.2	Dane County	
1.3.3	115 th Fighter Wing of the Wisconsin Air National Guard (WIANG)	
1.3.4	64 th Troop Command of the Wisconsin Army National Guard (WIARNG)	
1.3.5	Technical Advisory Committee	
1.3.6	Federal Aviation Administration	
1.3.7	Public	
1.4	Introduction to Noise Terminology	
1.5	How to Use This Document	1-9
2	Airport Background	2-1
2.1	Airport Facilities	2-2
2.2	Truax Field	2-2
2.3	Contribution to Local Economy	2-2
3	Land Use	3-1
3.1	Land Use Compatibility Guidelines Local Land Use	
3.2 3.3	Local Land Use	
5.5		
4	Existing Noise Compatibility Program	
4.1	Noise Abatement Measures	
4.2	Land Use Measures	
4.3	Program Management Measures	4-3
5	Development of Noise Exposure Contours	5-1
5.1	Terminal Area Forecast (TAF) Validation	5-1
5.2	Physical Description of the Airport Layout	5-2
5.3	Aircraft Noise and Performance Characteristics	
5.4	Annual Aircraft Operations	5-4
5.5	Runway Use	5-10
5.6	Aircraft Flight Tracks	5-14
5.7	Aircraft Engine Runup Operations	
5.8	Meteorological Data	5-50

5.9	Terrain Data	5-50
6	2022 and 2027 Noise Exposure Maps	6-1
6.1	Noise Exposure Map Figures	6-1
6.2	Land Use Compatibility within the 2022 and 2027 Noise Exposure Maps	6-9
7	Stakeholder Engagement	7-1
7.1	Technical Advisory Committee	7-1
7.2	Public Open Houses	7-2
7.3	Public Review and Comment on the Draft NEM Report	7-3
7.4	Project Newsletters	7-4
7.5	Project Website	7-4

Appendices

Appendix A: Noise Metrics	A-1
Appendix B: Existing Noise Compatibility Program	B-1
Appendix D-2: Stakeholder Consultation	
Appendix C: Noise Modeling Appendix D-1: Stakeholder Consultation Appendix D-2: Stakeholder Consultation	D-1-1

Figures

Figure ES-1. Existing Condition (2022) Noise Exposure Map	vii
Figure ES-2. Future Conditions (2027) Noise Exposure Map	ix
Figure 1-1. Overview of the FAA Part 150 Process	1-2
Figure 1-2. Example of a Day-Night Average Sound Level Calculation	1-8
Figure 3-1. Existing Land Use	3-5
Figure 5-1. Airport Diagram	
Figure 5-2. AEDT Runway Use	5-11
Figure 5-3. NMAP Runway Use	5-12
Figure 5-4. AEDT-Modeled Fixed-Wing Arrival Flight Tracks	5-25
Figure 5-5. AEDT-Modeled Fixed-Wing Departure Flight Tracks	5-27
Figure 5-6. AEDT-Modeled Fixed-Wing Circuit Flight Tracks	5-29
Figure 5-7. NMAP-Modeled Fixed-Wing Arrival Flight Tracks	5-31
Figure 5-8. NMAP-Modeled Fixed-Wing Departure Flight Tracks	5-33
Figure 5-9. NMAP-Modeled Fixed-Wing Circuit Flight Tracks	5-35
Figure 5-10. AEDT-Modeled Helicopter Arrival Flight Tracks	5-37
Figure 5-11. AEDT-Modeled Helicopter Departure Flight Tracks	5-39
Figure 5-12. NMAP-Modeled Helicopter Arrival Flight Tracks	5-41
Figure 5-13. NMAP-Modeled Helicopter Departure Flight Tracks	5-43
Figure 5-14. NMAP-Modeled Helicopter Circuit Flight Tracks	5-45
Figure 5-15. Modeled Engine Runup Locations for the Wisconsin Air and Army National Guard	5-49
Figure 6-1. Existing Condition (2022) Noise Exposure Map	6-3
Figure 6-2. Future Condition (2027) Noise Exposure Map	6-5
Figure 6-3. Comparison of Existing Condition (2022) and Future Condition (2027) Noise Exposure Map	
Figure 6-4. Comparison of Existing Condition (2022) and Future Condition (2027) Enlarged Insets of Figure 6	-36-11

Tables

Table ES-1. Existing (2022) and Forecast (2027) Land Use Compatibility	vi
Table ES-2. Existing (2022) and Forecast (2027) Noise Sensitive Sites	vi
Table ES-3. Part 150 Noise Exposure Map Checklist	xiii
Table 3-1: Part 150 Airport Noise / Land Use Compatibility Guidelines	3-2
Table 4-1. Status of 1991 Noise Abatement Measures	4-2
Table 4-2. Status of 1991 Land Use Measures	4-3
Table 4-3. Status of 1991 Program Management Measures	4-3
Table 5-1. Runway Specifications	5-2
Table 5-2. Operation Counts by Tower Category	5-5
Table 5-3. Modeled 2022 Annual Itinerant Operations	
Table 5-4. Modeled 2022 Annual Local Operations	5-7
Table 5-5. Modeled 2027 Annual Itinerant Operations	5-8
Table 5-6. Modeled 2027 Annual Local Operations	
Table 5-7. Runway Utilization for Fixed-Wing Aircraft	5-13
Table 5-8. AEDT-Modeled Itinerant Jet Model Track Utilization	5-16
Table 5-9. Military NMAP-Modeled Itinerant Fixed-Wing Model Track Utilization	
Table 5-10. AEDT-Modeled Itinerant Non-Jet Fixed-Wing Model Track Utilization	5-20
Table 5-11. AEDT-Modeled Local Fixed-Wing Model Track Utilization	5-23
Table 5-12. NMAP-Modeled Local Military Model Track Utilization	
Table 5-13. AEDT-Modeled Itinerant Civilian Helicopter Model Track Utilization	5-24
Table 5-14. NMAP-Modeled Military Itinerant Helicopter Model Track Utilization	5-24
Table 5-15. Modeled Engine Runup Activity for the Wisconsin Air and Army National Guard	
Table 6-1. Existing 2022 and Forecast 2027 Land Use Compatibility	
Table 6-2. Existing 2022 and Forecast 2027 Noise Sensitive Sites	6-10
Table 7-1. Member Organizations on the Technical Advisory Committee	
Table 7-2. Meeting Topics of the Technical Advisory Committee	
Table 7-3. Public Meetings	
Table 7-4. Top Ten Most Frequent Public Comments Received	7-3

This page intentionally left blank.



1 Introduction to Noise Compatibility Planning

Dane County Regional Airport (MSN) is undertaking a Noise Compatibility Planning Study in accordance with Title 14 of the Code of Federal Regulation Part 150 (14 CFR Part 150, or Part 150; herein referred to as "this Study" or "Part 150 Study"). The purpose of this Study is to develop an accurate Noise Exposure Map (NEM) that reflects current and future airport operations, including the Wisconsin Air National Guard (WIANG) replacement of F-16C aircraft with the F-35A Lightning II aircraft within the timeframe evaluated in this Study; to communicate noise exposure levels and land use compatibility associated with MSN aircraft operations to the surrounding communities; and to collaboratively develop recommendations aimed at addressing noncompatible land use using potential noise abatement, noise mitigation, and/or program management measures through a Noise Compatibility Program (NCP). The NEM and NCP prepared under this Study will be subject to Federal Aviation Administration (FAA) acceptance and ultimate approval of the airport-recommended NCP measures.

Part 150 describes a formal process for airport operators to address airport noise in terms of land use compatibility. The regulation establishes thresholds for aircraft noise exposure for specific land use categories. Part 150 studies are voluntary and allow airports to apply for federal funds to implement FAA-approved measures recommended by the County to reduce or eliminate incompatible land use.

Dane County is committed to reducing the effects of aircraft noise in nearby communities and has a long history of addressing community noise concerns associated with MSN aircraft operations. Dane County completed its first Part 150 Study for MSN in 1991. The NEM was accepted by the FAA in 1992, and NCP measures were approved by the FAA in 1993. Many of the noise abatement recommendations from the prior study have been successfully implemented by the County and were reviewed as a component of this Study. The current Study is expected to be completed in 2024.

MSN is well-known as a joint-use airport,⁴ serving both civilian and military operations since the late 1940s. The military refers to the Airport as Truax Field which is home to the WIANG 115th Fighter Wing Installation and the 64th Troop Command of the Wisconsin Army National Guard (WIARNG). The 115th Fighter Wing currently operates F-16C aircraft at Truax Field. In 2020, the United States Air Force (USAF) selected the 115th Fighter Wing to receive the latest technology fleet of F-35A Lightning II to replace the aging F-16C jets.⁵ This decision was based on public and agency consultation and analysis presented in the *USAF F-35A Operational Beddown Air National Guard Final Environmental Impact Statement* (USAF F-35 EIS)⁶ and finalized by the USAF in the associated Record of Decision.⁷ The 115th Fighter Wing is anticipated to begin flying the F-35A Lightning II within the next five years. The Airport is undertaking the Part 150 Study to ensure that the NEM reflects existing and future aircraft operations, including the

⁷ US Department of Defense. United States Air Force. "Record of Decisions for the Environmental Impact Statement United States Air Force F-35A Operational Beddown Air National Guard." Published April 23, 2020. Available at <u>https://www.federalregister.gov/documents/2020/04/23/2020-08597/record-of-decisions-for-the-environmental-impact-</u> <u>statement-united-states-air-force-f-35a-operational</u>. Accessed on 12/07/2022.



⁴ <u>https://crp.trb.org/acrpwebresource6/home/chapter-resources/chapter-4-operations-running-a-safe-and-efficient-airport/4-18-joint-use-airports/</u> Accessed on 12/07/2022.

⁵ <u>https://www.115fw.ang.af.mil/News/Article-Display/Article/2151068/truax-field-selected-to-receive-f-35-joint-strike-fighter/</u> Accessed on 12/07/2022.

⁶ US Department of Defense. United States Air Force. "United States Air Force F-35A Operational Beddown Air National Guard Environmental Impact Statement", on file with US Environmental Protection Agency as EIS No. 20200051. Published February 28, 2020. Available at https://cdxapps.epa.gov/cdx-enepa-ll/public/action/eis/details?eisId=290711. Accessed on 12/07/2022.

F-35 mission, and that the NCP addresses any noncompatible land uses resulting from MSN aircraft operations, including the introduction of the F-35A Lightning II aircraft.

1.1 Part 150 Process

In 1968, Congress responded to widespread community concern with aircraft noise resulting from the dawn of the jet age by passing the Aircraft Noise and Sonic Boom Act, which set standards for measurement of aircraft noise and established noise abatement regulations associated with the certification of aircraft. The FAA's emphasis on the relationship between aircraft noise and land use compatibility planning began with the passage of the Aviation Safety and Noise Abatement Act of 1979 (ASNA). This act gives the FAA the authority to issue regulations on noise compatibility planning. The Airport and Airway Improvement Act of 1982 provides a means for federal funding of projects to improve land use compatibility around airports. In response to ASNA, the FAA developed implementing regulations as currently codified in Title 14 of the Code of Federal Regulations (14 CFR Part 150), "Airport Noise Compatibility Planning."⁸

These voluntary Part 150 regulations set forth standards for airport operators to use when documenting noise exposure around airports and for establishing programs to minimize aircraft noise-related land use incompatibilities. By regulation, a Part 150 Study includes the following two principal elements (described in Sections 1.1.1 and 1.1.2):

- 1. Noise Exposure Map (NEM)
- 2. Noise Compatibility Program (NCP)

Acceptance of an NEM by the FAA is a prerequisite to their subsequent review and approval of measures recommended in an NCP. Figure 1-1 provides an overview of the FAA Part 150 process.

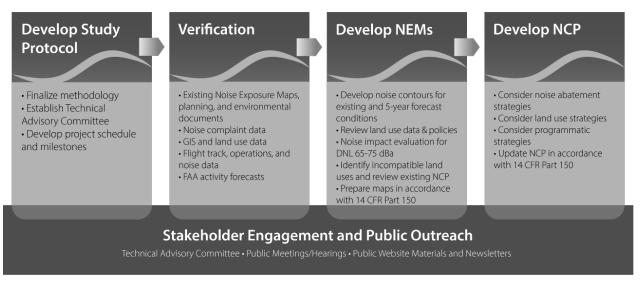


Figure 1-1. Overview of the FAA Part 150 Process Source: HMMH

Compatibility Planning. Accessed at <u>https://www.ecfr.gov/cgi-bin/text-idx?tpl=/ecfrbrowse/Title14/14cfr150 main 02.tpl</u> on 12/07/2022.



⁸ U.S. Government Publishing Office. Electronic Code of Federal Regulations, Title 14 CFR Part 150 – Airport Noise

1.1.1 Noise Exposure Map

The NEM document describes the airport layout and operation, aircraft-related noise exposure, land uses in the airport environs, and the resulting noise and land-use compatibility. Part 150 requires that NEM documentation address aircraft operations during two time periods:

- 1. The year of submission (the "existing conditions") and
- 2. A forecast year that is at least five years following the year of submission (the "forecast conditions").

The main elements in the NEM document are the two maps representing aircraft noise exposure and land use compatibility. The FAA maintains an NEM document checklist to ensure the documents include all the requirements contained in the Part 150 regulation, including tabulated data and results, and clear descriptions of the data collection and analysis undertaken in the development of the NEM.

1.1.2 Noise Compatibility Program

An NCP is a list of actions an airport proprietor recommends to address existing and future land use incompatibilities resulting from the noise of aircraft operations.

In addition to the NEM checklist, the FAA maintains an NCP checklist to ensure the documents include all the requirements of Part 150, such as:

- The development of the program
- Each measure the airport sponsor considered
- The reasons the airport sponsor elected to recommend or exclude each measure
- The entities responsible for implementing each recommended measure
- Implementation and funding mechanisms
- The predicted effectiveness of both the individual measures and the overall program

The FAA reviews and approves specific measures based on information contained in the NCP. Dane County may apply for grant funding for implementation of FAA-approved measures. A Dane Countyrecommended and FAA-approved measure does not require implementation of the measure but merely demonstrates that the measure is in compliance with Part 150. Additionally, if a measure requires subsequent FAA action, its implementation may require environmental study under the National Environmental Policy Act of 1969 (NEPA).

1.2 Dane County Regional Airport Part 150 Study

The Part 150 Study is divided into two phases: Phase 1 covers the development and submittal of the NEM, and Phase 2 is focused on the development and submittal of the NCP. This document is the final report for Phase 1 and includes all required elements for FAA acceptance of the 2022 NEM.

Dane County began the Part 150 Update in late 2021 and expects to submit the final NEM report to FAA in December 2022 for their acceptance of the document to be in accordance with 14 CFR Part 150 requirements. An open house was held in April 2022 to introduce the project to the community, to answer questions from the public, and to begin to understand the communities' concerns with noise



resulting from MSN aircraft operations. Section 6 provides the official Noise Exposure Maps for the existing conditions in 2022 and the five-year forecast conditions in 2027, with the predominant change being the replacement of the F-16C fleet with the F-35A fleet by the WIANG. Dane County will hold a thirty-day public comment period and a second public open house in the last quarter of 2022 to answer questions related to the NEM.

After completion of Phase 1, Phase 2 of the Study is expected to begin in early 2023, with a focus on updating the MSN NCP to address the noncompatible land uses documented in the NEM. Once complete, there will be a thirty-day public comment period on the NCP, a third public open house to answer questions related to the NCP, and a public hearing for the community to comment on the airport-recommended measures aimed at addressing noncompatible land uses resulting from the noise of MSN aircraft operations. Dane County expects to submit the updated NCP with their recommendations to address the noncompatible land uses to the FAA in 2024.

1.2.1 History of Noise Compatibility Planning at Dane County Regional Airport

MSN is committed to reducing the effects of aircraft noise and has a long history of addressing noncompatible land use at the Airport. Dane County completed its first Part 150 Study for MSN in 1991. The NEM was accepted by the FAA in 1992 as adhering to the requirements of Part 150, and the FAA issued their Record of Decision in 1993 for the airport-recommended NCP measures. A review of the current NCP is described in detail in Section 4, along with implementation status of each recommended measure.

MSN works closely with airport partners to reduce noise in the surrounding community by encouraging the use of noise abatement procedures and other takeoff/landing methods that reduce aircraft noise over noise sensitive areas. The success of noise abatement strategy depends largely on the cooperation of pilots, air traffic controllers, and airport officials. MSN has implemented several strategies to assist in noise abatement, including:

- Construction of Runway 3/21 for noise reduction purposes
- Creation of a Preferential Runway Use Program and preferred runway take-off procedures for military and commercial aircraft
- Installation of signage at ramp exit points that detail airport noise abatement procedures
- Construction of a "Hush House" that deflects noise skyward when testing military aircraft engines as part of regular maintenance⁹

Historically, the Airport has successfully implemented land use measures related to land use compatibility planning. MSN completed a Home Sales Assistance Program and purchased property surrounding the Airport to prevent incompatible land uses. The Airport worked with local jurisdictions to define an "airport affected area" to limit incompatible development in noise sensitive areas.¹⁰

Additionally, MSN continues to work with communities surrounding the Airport to address their noise concerns and devotes resources to monitoring and responding to noise complaints. Prior to the COVID-

¹⁰ <u>https://www.msnairport.com/about/ecomentality/noise_fag;</u> Accessed on 12/07/2022.



⁹ https://www.msnairport.com/about/ecomentality/Noise-Abatement; Accessed on 12/07/2022.

19 pandemic, which temporarily halted many in-person meetings, the Airport regularly held a semiannual noise meeting with the community and stakeholders.¹¹

In terms of military noise abatement operations, the 115th Fighter Wing typically arrives from and departs to the north of Truax Field as a noise abatement procedure to avoid overflight of Madison. However, use of this abatement procedure is not always possible due to weather conditions or other air traffic management constraints.

1.3 Roles and Responsibilities

Several groups are involved in the preparation of the MSN Part 150 Study and have provided important information to the Study Team that has been incorporated into this NEM document, including:

- The Wisconsin Bureau of Aeronautics (WBOA)
- Dane County, including its staff and consultant team
- The 115th Fighter Wing of the WIANG
- The 64th Troop Command of the WIARNG
- The MSN Part 150 Technical Advisory Committee (TAC)
- The FAA, and
- The public

1.3.1 Wisconsin Bureau of Aeronautics

In the state of Wisconsin, the WBOA administers all state and federal aid for airport improvements. The WBOA retained a team of consultants led by Harris Miller Miller & Hanson Inc. (HMMH) to assist with the technical tasks required to fulfill Part 150 analysis and documentation requirements. The consultant team also includes Mead & Hunt and the Jones Payne Group.

1.3.2 Dane County

As the airport operator, Dane County submits the NEM, recommends NCP measures, pursues implementation of the adopted NCP measures, and manages the consultant team. Dane County also leads public engagement efforts related to the Part 150 Study.

1.3.3 115th Fighter Wing of the Wisconsin Air National Guard (WIANG)

The WIANG has three main bases in the state of Wisconsin. The 115th Fighter Wing Installation of the WIANG is located at Truax Field within MSN. The 115th Fighter Wing has both a state and federal mission to carry out. As of 2022, the installation operates 23 F-16C Block 30 fighter aircraft and one RC-26B Metroliner. The USAF selected the 115th Fighter Wing to host the F-35A mission and receive a new fleet of F-35A Lightning II aircraft beginning in Spring of 2023. The 115th Fighter Wing is planning a phased replacement of the F-16C fleet with F-35A aircraft. The Study Team consulted with the 115th Fighter Wing to understand their plans for operation of F-35A aircraft during the forecast year timeframe and

¹¹ <u>https://www.msnairport.com/about/ecomentality/Noise-Abatement;</u> Accessed on 12/07/2022.



obtain military operational activity. The Study Team obtained concurrence from the 115th Fighter Wing for military noise model inputs.

1.3.4 64th Troop Command of the Wisconsin Army National Guard (WIARNG)

The WIARNG is made up of approximately 7,700 soldiers including a headquarters staff in Madison and four major commands located throughout 67 Wisconsin communities. The 64th Troop Command (one of the four major commands) is located at Truax Field in MSN. Administered by the National Guard Bureau (a joint bureau of the departments of the Army and Air Force), the ARNG has both a federal and state mission. The dual mission, a provision of the U.S. Constitution and the U.S. Code of Laws, results in each Soldier holding membership in both the National Guard of their state and in the U.S. Army. The WIARNG operates UH-60M Black Hawk helicopters at Truax Field within MSN. The Study Team obtained concurrence from the 64th Troop Command for military noise model inputs.

1.3.5 Technical Advisory Committee

Part 150 studies benefit from the creation and participation of a TAC. Representatives invited to serve on the TAC represent their respective groups and/or constituencies. The purpose of the TAC is to bring a broad range of stakeholder perspectives to the Study. TAC members participate in regular meetings, distribute information about the Study to their constituencies/ organizations, and review technical components of the Study. The TAC's role is advisory in nature; members do not have decision-making authority over elements of the Study. That is, the TAC may offer opinions, advice, and guidance to the Study, but Dane County as the operator of MSN has the sole discretion to accept or reject the TAC recommendations in accordance with Part 150 regulations.

TAC membership includes:

- MSN staff
- WBOA staff
- FAA Airport District Office (ADO)
- FAA air traffic control tower (ATCT)
- 115th Fighter Wing of the WIANG
- 64th Troop Command of the WIARNG
- Airport tenants, users, and operators
- Local land use jurisdictions

1.3.6 Federal Aviation Administration

The FAA reviews the operational forecast for consistency with their Terminal Area Forecast (TAF) and any non-standard noise modeling requests. The FAA reviews the Part 150 submission to determine whether the technical work, consultation, and documentation comply with Part 150 requirements. The FAA provides acceptance of the NEM.

The FAA evaluates recommended NCP measures individually with respect to a criteria framework and determines whether each measure merits approval, disapproval, or further review for the purposes of Part 150. In addition, the FAA reviews the details of the technical documentation for broader issues of



safety and ensures consistency of recommended noise abatement measures with applicable federal law. Finally, the FAA issues the Record of Approval (ROA) for the recommended measures in the NCP.

FAA involvement includes participation by staff from at least three parts of the agency:

- The Office of Environment and Energy
- The Air Traffic Organization
- The Office of Airports

The **Office of Environment and Energy** (AEE), located in FAA headquarters, reviews complex technical, regulatory, and legal matters of national environmental policy significance.

The **Air Traffic Organization** includes the Air Traffic Controllers and support staff. MSN's ATCT provides input on operational data, judgment regarding safety and capacity effects of alternative noise abatement measures, and shares input on implementation requirements.

Three groups in the **Office of Airports** are involved:

- The Chicago ADO is the main point of contact for reviews, compliance, and direction as the Part 150 Update study progresses.
- 2. The Great Lakes Region Office is responsible for determining if the documentation satisfies all Part 150 requirements and has final review of the NCP for adequacy in satisfying technical and legal requirements.
- 3. Headquarters ensures consistency with Part 150 regulations and reviews of national importance.

Prior to acceptance of the NEM/NCP documentation and approval of the airport-recommended NCP measures, the FAA conducts a Lines-of-Business review, which includes Air Traffic, Flight Standards, Legal, Special Programs, Planning and Requirements, Flight Procedures, and Regional Review.

1.3.7 Public

Members of the public were given opportunities to follow the Study's progress and provide input. The public was encouraged to stay abreast of progress by visiting the Study website, reviewing the project newsletters, participating in the public open houses, and submitting comments on the draft documents.

1.4 Introduction to Noise Terminology

Information presented in this NEM document relies upon a reader's understanding of the characteristics of noise (unwanted sound), the effects noise has on persons and communities, and the metrics or descriptors commonly used to quantify noise. The properties, measurement, and presentation of noise involve specialized terminology. This section presents an overview and Appendix A contains more information on noise metrics.

Sound is a physical phenomenon consisting of minute vibrations (waveforms) that travel through a medium such as air or water. **Noise** is sound that is unwelcome.



Noise metrics may be thought of as measures of noise 'dose'. There are two main types, describing (1) single noise events (single-event noise metrics) and (2) total noise experienced over longer time periods (cumulative noise metrics). Single-event metrics indicate the intrusiveness, loudness, or noisiness of individual aircraft events. Cumulative metrics consider the frequency of noise events as well as the time of day in which they occur. Unless otherwise noted, all noise metrics presented in Part 150 documentation are reported in terms of the A-weighted decibel or dB.

Noise sensitivity is greater at night because background (ambient) sound levels tend to be lower at night and people tend to be sleeping. DNL represents noise as it occurs over a 24-hour period, treating noise events occurring at night (10 p.m. to 7 a.m.) with a 10 dB weighting.¹² This 10 dB weighting is applied to account for greater sensitivity to nighttime noise and the fact that events at night are often perceived to be more intrusive than daytime (see Figure 1-2). An alternative way of describing this adjustment is that each event occurring during the nighttime period is calculated as if it were equivalent to ten daytime events. For purposes of Part 150, DNL is normally calculated through use of aircraft operations data averaged over a longer period, such as a year, to smooth out fluctuations occurring in day-to-day operations. The DNL depicted by an NEM is often referred to as the annual average daily DNL.

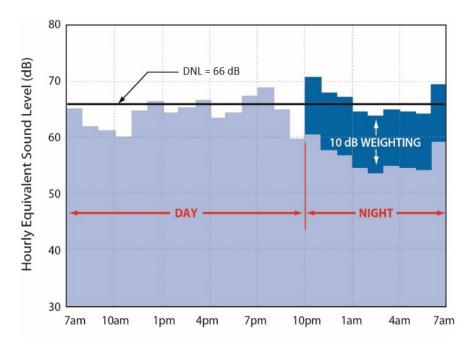


Figure 1-2. Example of a Day-Night Average Sound Level Calculation Source: HMMH

¹² For the regulatory definition of DNL see 14CFR Part 150 §150.7 Definitions. <u>http://www.ecfr.gov/cgi-bin/text-idx?SID=f8e6df268e3dad2edb848f61b9a0fb51&mc=true&node=pt14.3.150&rgn=div5</u>; Accessed on 12/07/2022.



1.5 How to Use This Document

This document and the Part 150 Study it represents were undertaken in accordance with the requirements of the Part 150 regulation in Title 14 of the Code of Federal Regulations. The FAA-maintained NEM checklist is provided on page xiii that enumerates specific FAA requirements and identifies the associated location of the supporting text in this document and its appendices.

This document is organized as follows:

- Chapter 1 introduces Part 150 and the history of noise compatibility planning at MSN.
- Chapter 2 provides background information regarding the Airport.
- Chapter 3 describes land use in the MSN Part 150 Study area.
- Chapter 4 describes the existing MSN Noise Compatibility Program and reports the implementation status for each measure.
- Chapter 5 describes the development of the aircraft noise exposure contours, including the noise modeling methodology and inputs.
- Chapter 6 presents the official 2022 and 2027 Noise Exposure Maps and resulting land use compatibility.
- Chapter 7 reports stakeholder engagement efforts undertaken during the Part 150 process to date.



This page intentionally left blank.



2 Airport Background

Dane County Regional Airport is located in south central Wisconsin approximately four miles northeast of downtown Madison and five miles from the University of Wisconsin campus. It is owned and operated by Dane County. The small hub Airport provides commercial and general aviation service to the Madison Metropolitan Area. The Airport is a joint-use military and civilian facility.

Madison Municipal Airport, as it was originally named, opened in 1939 and included four 3,500-foot paved runways, a small terminal building, and a stone hangar. In 1942, the City of Madison leased the Airport to the U.S. Army Air Corps for use as a radio technical training school during World War II. During the time the U.S. Army Corps occupied the Airport, the airfield was expanded to 2,140 acres and the runways were rebuilt. The airfield was renamed Truax Field in honor of Lt. Thomas Leroy Truax, the first person from Madison, Wisconsin to lose his life in an air crash while serving his country during World War II.

After World War II ended, the Federal Government deactivated Truax Field and returned control to the City of Madison. In 1948, the WIANG was established and stationed in Madison. In 1951, following the start of the Korean War, the USAF took control of the airfield and the WIANG was activated. During that time, the north/south runway (Runway 18/36) was extended 2,000 feet south, making it the primary runway, totaling 7,600 feet. Truax Field was among several facilities the Department of Defense closed in 1964 and the USAF phased out its presence at the airfield by 1968.

The City of Madison completed a long-range master plan in 1962, designing a new terminal and taxiway system. The city also completed an airport improvement study in 1967 which kickstarted several construction projects after its approval. Airport ownership transferred from the City of Madison to Dane County in 1974 and upon transfer, the Airport was renamed Dane County Regional/Truax Field. Throughout the 1970s and 1980s, the runways were reconstructed and expanded and the terminal tripled in size, with an extensive expansion.

In 1990, the Airport served over 1 million passengers and in 1991 the terminal was expanded again to over 125,000 square feet. The first Part 150 study began in 1990 and the NCP led to the construction of Runway 3/21 to reduce the effects of aircraft noise on surrounding communities. The 7,200-foot runway opened in 1998 and it was the first new runway built on the airfield since 1942.

In the 2000s, the Airport continued to modernize with runway reconstruction, parking expansion, and a terminal modernization that doubled it in size to 274,000 square feet. In the 2010s, the Airport completed several projects intended to protect environmental resources and improve the safety of the airfield, such as installing a glycol management system, improving snow removal infrastructure, and constructing Taxiway M. In 2020, a two-phase terminal modernization program began to improve passenger facilities and work continues.^{13,14}

¹⁴ Dane County Regional Airport. Airport Master Plan and FAR Part 150 Noise Compatibility Study. September 1991.



¹³ https://www.msnairport.com/about/facilities_maps/history; Accessed on 12/07/2022.

2.1 Airport Facilities

Airside facilities at MSN currently include three runways, an extensive taxiway system, and four ramp areas that support general aviation, air carrier, military, and air cargo services. Landside facilities include an air traffic control tower, a fixed base operator that operates the south and east ramps, a terminal building located on the west ramp, air cargo support buildings located on the south ramp, and WIANG and WIARNG facilities located on the southeast side of the Airport. MSN has an extensive road network around the airfield with surface parking lots and a multi-story parking structure that is connected to the terminal on the ground floor and via a skywalk on the second level.

The terminal building contains two levels, one ticketing level, and one concourse level. The ticketing level contains ticket counters, baggage claim, meeting rooms, the Robert B. Skuldt Conference Room, an art display area, and car rental counters, along with access to ground transportation. The secure concourse level encompasses 13 gates, administrative offices, concessions, and two security checkpoints, along with passenger amenities such as a business center, mother's lounge, and restrooms.

2.2 Truax Field

The military refers to their portion of MSN (located on the southern part of the airfield) as Truax Field. The WIANG 115th Fighter Wing is equipped with F-16C as their primary aircraft and the RC-26B Metroliner as a secondary aircraft. The WIARNG 64th Troup Command operates the UH-60M helicopter out of Truax Field. The WIANG is tasked to carry out both federal and state missions. The federal mission is to ensure the security of America's skies. As part of the total force WIANG provides operationally ready combat units and personnel to fulfill wartime, peacetime and contingency commitments when called to action. The unit's state mission includes providing protection of life and property, and preserving peace, order and public safety. The 115 FW staffs and trains flying units to provide disaster relief in times of earthquakes, hurricanes, floods and forest fires, search and rescue, protection of vital public services, and defense support to civil authorities. The 64th Troup Command provides administrative, training, and logistical support to specialized units within the WIARNG.

2.3 Contribution to Local Economy

Based on 2012 data, MSN contributes approximately \$500 million to the regional economy annually and directly and indirectly supports 10,000 jobs. Nearly 6,500 workers are employed in Dane County as a direct result of airport operations and facilities use, ranking the Airport as the third largest full-time employer in the County. This generates over \$140 million in wages to airport-related workers in Dane County, with over \$82 million in secondary wages paid to workers throughout the County.¹⁵

The Airport receives no local tax revenue and airport funds are derived from airport operations. The primary tenants of the Airport are the commercial airlines, which currently include American Airlines, Delta Air Lines, Frontier Airlines, Sun Country Airlines, and United Airlines, along with FedEx that provides air cargo services.

Other revenue sources include parking revenues, terminal building tenants such as rental car agencies and restaurants, and multiple airport property tenants. MSN owns land along the International Lane

https://www.msnairport.com/documents/pdf/Highlights.pdF; Accessed on 12/07/2022.



¹⁵ Dane County Regional Airport. Sustainability Plan Highlights. 2014.

corridor to the west and along US Highway 51 to the east. Referred to as the AirPark, it covers approximately 300 acres and major tenants include the Madison Area Technical College, Wisconsin Aviation, and Great Lakes Higher Education Corp.¹⁶ Fixed base operator, Wisconsin Aviation, provides general aviation services at MSN.

The Airport contains two Foreign Trade Zone (FTZ) sites, totaling 123 acres, that provide another source of revenue for Dane County. FTZ sites are established through the U.S. Department of Commerce and refer to areas located in or near a port of entry where certain merchandise can be imported without going through formal customs entry procedures or paying import duties. Companies value these zones as they are typically not charged tariffs on their inventory until it is sold, saving money and improving cash flow.¹⁷ FTZs enhance business development and air cargo demand in the greater Madison and Dane County area.

¹⁷ <u>https://www.msnairport.com/about/facilities_maps/Foreign-Trade-Zone;</u> Accessed on 12/07/2022.



¹⁶ <u>https://www.msnairport.com/about/news/economic_impact;</u> Accessed on 12/07/2022.

This page intentionally left blank.



3 Land Use

Part 150 requires the review of land uses located in the airport environs to understand the relationship between those land uses and the noise exposure associated aircraft operations. This includes delineation of land uses within the 65 DNL and higher aircraft noise exposure contours and identification of noise sensitive uses. Identification of a noise sensitive use within the 65 DNL contour does not necessarily mean that the use is either considered noncompatible or that it is eligible for mitigation. Rather, identification merely indicates that the use may be considered noncompatible and requires further investigation.

This chapter provides an overview of the municipal jurisdictions with authority to regulate land use in the vicinity of MSN, a description of recommended land uses that are deemed generally compatible under Appendix A of Part 150, the land use data collection and verification process, and an overview of existing land uses classifications in the vicinity of the Airport.

3.1 Land Use Compatibility Guidelines

The objective of airport noise compatibility planning is to promote compatible land use in communities surrounding airports. Part 150 requires the review of existing land uses surrounding an airport to determine land use compatibility associated with aircraft activity at the Airport.

The FAA has published land use compatibility designations, as set forth in Part 150, Appendix A, Table 1 (reproduced here as Table 3-1). As Table 3-1 indicates, the FAA generally considers all land uses to be compatible with aircraft-related noise exposure in terms of DNL below 65 dB, including residential parcels, hotels, retirement homes, intermediate care facilities, hospitals, nursing homes, schools, preschools, and libraries. These categories will be referenced throughout the Part 150 process.



Table 3-1: Part 150 Airport Noise / Land Use Compatibility Guidelines

Source: Part	150, Appendix A,	Table 1, 2007
Sourcerr are	100, 1000000000000000000000000000000000	10010 1, 2007

	Yearly Day-Night Average Sound Level [DNL] in Decibels								
Land Use	<65	65-70	70-75	75-80	80-85	>85			
Residential Use									
Residential other than mobile homes	Y	N(1)	N(1)	N	N	Ν			
and transient lodgings									
Mobile home park	Y	Ν	N	N	N	Ν			
Transient lodgings	Y	N(1)	N(1)	N(1)	N	Ν			
Public Use									
Schools	Y	N(1)	N(1)	N	N	Ν			
Hospitals and nursing homes	Y	25	30	N	N	Ν			
Churches, auditoriums, and concert	Y	25	30	N	N	Ν			
halls									
Governmental services	Y	Y	25	30	N	Ν			
Transportation	Y	Y	Y(2)	Y(3)	Y(4)	Y(4)			
Parking	Y	Y	Y(2)	Y(3)	Y(4)	Ν			
Commercial Use	•		•	•					
Offices, business and professional	Y	Y	25	30	N	Ν			
Wholesale and retailbuilding	Y	Y	Y(2)	Y(3)	Y(4)	Ν			
materials, hardware and farm									
equipment									
Retail trade—general	Y	Y	25	30	N	Ν			
Utilities	Y	Y	Y(2)	Y(3)	Y(4)	Ν			
Communication	Y	Y	25	30	N	Ν			
Manufacturing and Production	•		•	•					
Manufacturing general	Y	Y	Y(2)	Y(3)	Y(4)	Ν			
Photographic and optical	Y	Y	25	30	N	Ν			
Agriculture (except livestock) and	Y	Y(6)	Y(7)	Y(8)	Y(8)	Y(8)			
forestry									
Livestock farming and breeding	Y	Y(6)	Y(7)	N	N	Ν			
Mining and fishing, resource	Y	Y	Y	Y	Y	Y			
production and extraction									
Recreational									
Outdoor sports arenas and spectator	Y	Y(5)	Y(5)	N	N	Ν			
sports									
Outdoor music shells, amphitheaters	Y	Ν	N	N	N	Ν			
Nature exhibits and zoos	Y	Y	N	N	N	Ν			
Amusements, parks, resorts and	Y	Y	Y	N	N	Ν			
camps									
Golf courses, riding stables, and water	Y	Y	25	30	N	Ν			
recreation									

Key to Table 3-1

SLUCM: Standard Land Use Coding Manual

Y(Yes): Land use and related structures compatible without restrictions.

N(No): Land use and related structures are not compatible and should be prohibited.

NLR: Noise Level Reduction (outdoor to indoor) to be achieved through incorporation of noise attenuation into the design and construction of the structure.

25, 30, or 35: Land use and related structures generally compatible; measures to achieve NLR of 25, 30, or 35 A-weighted decibels (dB) must be incorporated into design and construction of structure.

Notes for Table 3-1

The designations contained in this table do not constitute a federal determination that any use of land covered by the program is acceptable or unacceptable under Federal, State, or local law. The responsibility for determining the acceptable and permissible land uses and the relationship between specific properties and specific noise contours rests with the local authorities. FAA determinations under Part 150 are not intended to substitute federally determined land uses for those determined to be appropriate by local authorities in response to locally determined needs and values in achieving noise compatible land uses.

- Where the community determines that residential or school uses must be allowed, measures to achieve outdoor to indoor Noise Level Reduction (NLR) of at least 25 dB and 30 dB should be incorporated into building codes and be considered in individual approvals. Normal residential construction can be expected to provide a NLR of 20 dB, thus, the reduction requirements are often started as 5, 10, or 15 dB over standard construction and normally assume mechanical ventilation and closed windows year-round. However, the use of NLR criteria will not eliminate outdoor noise problems.
- 2) Measures to achieve NLR of 25 dB must be incorporated into the design and construction of portions of these buildings where the public is received, office areas, noise sensitive areas, or where the normal noise level is low.
- 3) Measures to achieve NLR of 30 dB must be incorporated into the design and construction of portions of these buildings where the public is received, office areas, noise sensitive areas or where the normal noise level is low.
- 4) Measures to achieve NLR of 35 dB must be incorporated into the design and construction of portions of these buildings where the public is received, office areas, noise sensitive areas, or where the normal noise level is low.
- 5) Land use compatible provided special sound reinforcement systems are installed.
- 6) Residential buildings require an NLR of 25.
- 7) Residential buildings require an NLR of 30.
- 8) Residential buildings not permitted.



3.2 Local Land Use

MSN is located in Dane County, Wisconsin, approximately four miles northeast of the city of Madison. Local municipalities have primary authority over land use decisions in the vicinity of the Airport.

Dane County

Dane County has adopted land use ordinances designed to protect and maintain compatible land use around the Airport. This includes the creation of an "Airport Affected Area" and notification on the plat or survey map of subdivided properties located within an area subject to heightened noise levels due to aircraft.

City of Madison

The City of Madison follows the Dane County airport noise compatibility zoning requirements. There are a number of land uses within the city of Madison which are located within the existing and future NEM contours, including residential and mobile home communities, commercial, mixed use, public use, and recreational/open space.

Town of Burke

The Town of Burke follows the Dane County airport noise compatibility zoning requirements. The town of Burke is located north and east of the Airport. Land use located within the existing and future noise contour is primarily open land with a limited area of residential land use.

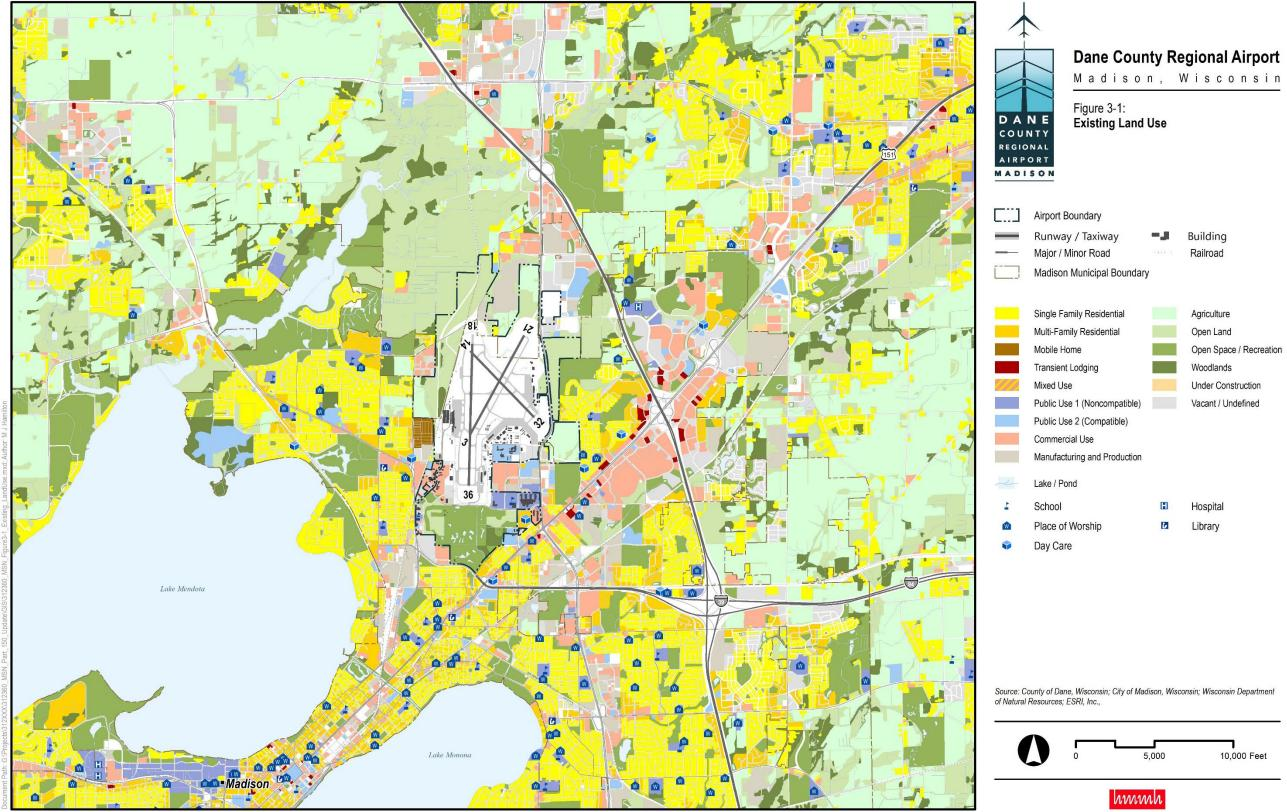
3.3 Land Use Data Collection and Verification

The Study Team defined a study area that meets the regulatory requirements¹⁸ of Part 150 and collected detailed land use information from municipalities throughout the study area. Land use data collection and verification focused on the area expected to be within the 65 DNL contour. This data collection area is based on prior experiences collecting land use survey data and was based on the potential extent of the contours for this Part 150 Study. The jurisdictions determined to potentially have land uses within the 65 DNL or higher aircraft noise exposure areas were consulted to obtain and document existing land uses, and to discuss local land use controls and/or policies. The collected land use and zoning information were summarized according to the Part 150 land use categories and parcels were verified with number of noncompatible land uses based on type (residential, school, etc.). The Study Team conducted a field visit to perform a "windshield survey" to verify land uses within the study area. Figure 3-1 presents the existing land use.

¹⁸ The land use data collection area covered the area to at least beyond 30,000' (approximately 5 nautical miles) from each runway end.



Figure 3-1. Existing Land Use



hmmh



Figure 3-	1:	
Existing	Land	Use

Airport Boundary		
Runway / Taxiway	- 1	Building
Major / Minor Road	$(1, (1, \dots))$	Railroad
Madison Municipal Boundary		
Single Family Residential		Agriculture
Multi-Family Residential		Open Land
Mobile Home		Open Space / Recreation
Transient Lodging		Woodlands
Mixed Use		Under Construction
Public Use 1 (Noncompatible)		Vacant / Undefined
Public Use 2 (Compatible)		
Commercial Use		
Manufacturing and Production		
Lake / Pond		
School		Hospital
Place of Worship	Ŀ	Library
Day Care		

This page intentionally left blank.



4 Existing Noise Compatibility Program

As a result of the 1991 Part 150 Study, Dane County implemented a Noise Compatibility Program at MSN with the approval of all 23 Dane County-recommended measures as provided in the FAA's ROA. A copy of the ROA is included in Appendix B. The 1991 Part 150 documentation includes detailed description of the recommended measures and analyses of the potential benefits of each measured considered. The MSN NCP measures focus on the following three strategies to reduce or prevent noncompatible land use:

- 1. Noise abatement (NA)
- 2. Land use (LU), including noise mitigation
- 3. Program management (PM)

This chapter summarizes the measures in the 1991 Study and evaluates their current implementation status and compliance as applicable. A full review of the measures and analysis related to their implementation status, as determined by the Study Team is included in Appendix B.

4.1 Noise Abatement Measures

Noise abatement measures are those that control noise at the source; such measures include airport layout modifications, noise barriers, flight path changes, preferential runway use, and arrival and departure procedures. The intention of noise abatement measures in the NCP is to reduce the number of people and noise-sensitive properties exposed to aircraft noise of 65 DNL or greater.

For this Part 150 Study, the Dane County recommended noise abatement measures contained in the FAA's ROA were reviewed to assess implementation status and compliance. Flight track and aircraft identification data covering calendar year 2021 was obtained from Envirosuite, which includes data from the FAA's National Offload Program (NOP) that is a component of the FAA's System Wide Information Management (SWIM) data feed. This aircraft operational data provided the primary basis for evaluating the extent to which the approved noise abatement measures from the original 1991 MSN NCP are implemented and in compliance with the intent of each of the measures.

Table 4-1 lists the Dane County-recommended noise abatement measures approved by the FAA and summarizes the implementation status of each measure as described in the 1991 NCP and 1993 ROA. Dane County implemented all nine (9) noise abatement measures.



Measure Number	Flight Procedures Addressed	Implementation Status
NA-1	Continue the existing runway use program	Superseded by NA-7
NA-2	Continue requiring aircraft departing on Runway 31 to passNA-2through 2,500 feet mean sea level (MSL; 1,600 feet above ground level) before turning left	
NA-3	Establish visual approach and departure corridors for helicopters	Implemented
NA-4	Encourage use of noise abatement departure procedures by operators of jet aircraft	Implemented
NA-5	NA-5 Encourage Air National Guard to construct a hush house for F-16C engine maintenance runups prior to converting its fleet	
NA-6	Build new 6,500-foot Runway 3-21	Implemented
NA-7	Adopt runway use system preferring departures on Runways 3, 31, and 36 and arrivals on Runways 13, 18, and 21	Implemented
NA-8	Require east and southbound aircraft exceeding 12,500 pounds and departing on Runway 3 to climb on runway heading through 2,500 feet MSL before turning right	Implemented
NA-9	Require all aircraft exceeding 12,500 pounds and departing Runway 21 to turn left 10 degrees as soon as safe and practicable	Implemented

Table 4-1. Status of 1991 Noise Abatement Measures

Source: HMMH, 2022

4.2 Land Use Measures

Land use measures address aircraft noise in areas of high noise exposure that cannot be eliminated through the implementation of noise abatement measures. Corrective land use measures, which are typically implemented by an airport operator, include land acquisition and sound insulation treatments of structures. In contrast, preventive measures prohibit the introduction of new noncompatible land uses and/or notifying potential buyers of properties affected by aircraft noise; such measures are typically implemented by the local planning and zoning jurisdictions. Neither the FAA nor Dane County has regulatory authority to control land uses around airports. Dane County recognizes that state and local governments are responsible for land use planning, zoning, and regulation.

Table 4-2 lists the Dane County-recommended land use measures approved by the FAA and summarizes the implementation status of each measure. Dane County implemented four (4) of the eleven (11) land use measures.

Measure Number	Land Use Measures Addressed	Implementation Status
LU-1	Maintain existing compatible zoning in the airport vicinity	Implemented
LU-2	Define "airport affected area" for purposes of implementing Wisconsin Act 136 ¹⁹	Implemented
LU-3	Adopt airport noise overlay zoning	Not implemented
LU-4	Amend subdivision regulations to require dedication of noise and avigation easements of plat notes on final plat	Implemented
LU-5	Consider amending County subdivision regulations to prevent subdivision of land zoned A-1 Agriculture	Not implemented
LU-6	Amend building codes to provide soundproofing standards for noise-sensitive development in airport noise overlay zones	Not implemented
LU-7	Amend local land use plans to reflect noise compatibility plan recommendations and establish airport compatibility criteria for project review	Not implemented
LU-8	Follow through with planned land acquisition in Cherokee Marsh and Token Creek Park areas	Not implemented
LU-9	Consider expanding land acquisition boundaries in Cherokee Marsh and Token Creek areas	Not implemented
LU-10	Establish sales assistance or purchase assurance program for homes impacted by noise above 70 Ldn ²⁰	Implemented
LU-11	Install sound insulation for schools impacted by noise above 65 Ldn	Not implemented

Table 4-2. Status of 1991 Land Use Measures

Source: HMMH, 2022

4.3 Program Management Measures

Program management measures enable Dane County to monitor the implementation and compliance of the recommended noise abatement and land use management measures, as well as enhance stakeholders' understanding of aircraft noise. Program management measures are critical to the success of the NCP implementation. Table 4-3 lists the Dane County recommended program management measures approved by the FAA and summarizes the implementation status of each measure. Dane County implemented all three (3) program management measures.

Table 4-3. Status of 1991 Program Management Measures

Source: HMMH, 2022

Measure Number	Ieasure Number Program Measures Addressed	
PM-1	Program monitoring and noise contour updating	Implemented
PM-2	Evaluation and update of the plan	Implemented
PM-3	Noise complaint response	Implemented

²⁰ Ldn is the same as DNL for the purposes of this report; Ldn was more commonly used when the 1991 NCP was developed, while DNL is used more often in the present day.



¹⁹ The 1985 Wisconsin Act 136, originally numbered as Wis. Stat. 66.31

This page intentionally left blank.



5 Development of Noise Exposure Contours

Consistent with Part 150 requirements, the aircraft noise exposure contours for this Study were prepared using the most recent release of the FAA's Aviation Environmental Design Tool (AEDT) that was available at the outset of the study, Version 3d. AEDT is a software system developed by the FAA that models aircraft performance in space and time to estimate fuel consumption, emissions, noise and air quality consequences.²¹ AEDT is the FAA-approved tool for determining the cumulative effect of aircraft noise exposure around airports. Statutory requirements for AEDT use are defined in Part 150, "Airport Noise Compatibility Planning."

The noise exposure from the WIANG and WIARNG's aircraft operations were computed with the Department of Defense's NOISEMAP (NMAP) software, Version 7.3. The operations of all based military aircraft were modeled in NMAP. Data for the NMAP modeling was based on the modeling from the USAF F-35 EIS, including updates based on data provided by the Air and Army National Guard. Transient military aircraft were identified and characterized using data collected from the MSN Operations Team.

Transient military tanker and transport aircraft were modeled in AEDT, and the remaining military aircraft were modeled in NMAP. The noise grid output of the NMAP model was combined with the AEDT output to generate contours for the average annual daily DNL contours. In accordance with the definition of the DNL metric, daytime is between 7 AM and 10 PM and nighttime is between 10 PM and 7 AM. These day and night definitions are used through this NEM unless specified otherwise.

Sections 5.1 through 5.9 describe the required AEDT and NMAP inputs, which include:

- Terminal Area Forecast (TAF) validation (Section 5.1)
- Physical Description of the Airport Layout (Section 5.2)
- Aircraft Noise and Performance Characteristics (Section 5.3)
- Annual aircraft operations (Section 5.4)
- Runway use (Section 5.5)
- Aircraft flight tracks (Section 5.6)
- Aircraft engine runup operations (Section 5.7)
- Meteorological Data (Section 5.8)
- Terrain Data (Section 5.9)

5.1 Terminal Area Forecast (TAF) Validation

The FAA annually releases a forecast of operations for airports in the National Plan of Integrated Airport Systems (NPIAS) known as the Terminal Area Forecast (TAF).²² The most recent FAA publication at the

²² FAA defines the TAF: "The Terminal Area Forecast (TAF) is the official FAA forecast of aviation activity for U.S. airports. It contains active airports in the National Plan of Integrated Airport Systems (NPIAS) including FAA-towered airports, Federal contract-towered airports, non-federal towered airports, and non-towered airports. Forecasts are prepared for major users of the National Airspace System including air carrier, air taxi/commuter, general aviation, and military. The forecasts are prepared to meet the budget and planning needs of the FAA and provide information for use by state and local authorities, the aviation industry, and the public." Source: https://www.faa.gov/data_research/aviation/taf; Accessed on 12/07/2022.



²¹ <u>https://aedt.faa.gov/;</u> Accessed on 12/07/2022.

outset of this Study is the 2021 TAF. As part of this Part 150 Study, the FAA TAF was analyzed against standard aviation forecasting methodologies. This analysis of the TAF confirmed that the 2021 TAF is the preferred forecast for this Part 150 Study, as it most accurately accounts for COVID-19 impacts and likely recovery scenarios.

The TAF does not contain detailed military operations statistics. To make sure that military operations are modeled with the best possible data, one recommended adjustment to the 2021 FAA TAF is to include military operations as projected by the local Air National Guard and the Army National Guard units at MSN/Truax Field. Both units provided current and detailed operations statistics and aircraft fleet management information to the MSN Part 150 Study Team for their respective military operations during the Part 150 forecast period. Additional information related to the TAF Validation can be found in Appendix C.

5.2 Physical Description of the Airport Layout

MSN is located approximately 5.5 miles northeast of downtown Madison in Dane County, Wisconsin. The airport layout is comprised of three runways, Runway 18/36, Runway 3/21, and Runway 14/32. Figure 5-1 shows the current airport diagram and Table 5-1 provides the runway specifications used in modeling the existing condition.

The number used to designate each runway end reflects, with the addition of a trailing "0", the magnetic heading of the runway to the nearest 10 degrees from the perspective of the pilot. Runway 18/36 is oriented along approximate magnetic headings of 180 degrees and 360 degrees and is 9,006 feet long by 150 feet wide. Runway 3/21 is oriented along approximate magnetic headings of 30 degrees and 210 degrees and is 7,200 feet long by 150 feet wide. Runway 14/32 is oriented along approximate magnetic headings of 140 degrees and 320 degrees and is 5,846 feet long by 150 feet wide. There is one helipad location on the East Ramp area of the Airport.

Runway length, runway width, instrumentation, and declared distances affect which runway an aircraft will use and under what conditions, and therefore, will determine the rate of utilization of a runway relative to the other runways at the Airport.

					-				
Runway End	Latitude	Longitude	Elevation (ft. MSL)	Length (ft.)	Approach Angle (degrees)	Threshold Crossing Height (ft)	Displaced Thresholds (ft)		
3	43.133302	-89.341758	860.8	7,199	3	49	431		
14	43.147908	-89.341564	858.9	5,846	3	45	477		
18	43.149136	-89.341025	860.3	9,005	3	57	400		
21	43.150581	-89.328683	886.6	7,199	3	53	-		
32	43.136286	-89.326469	861.5	5,846	3	56	-		
36	43.124444	-89.342166	862.0	9,005	3	59	1,001		
H1* 43.141342 -89.327650 859.0 N/A									
* H1 denotes the location of the helipad									

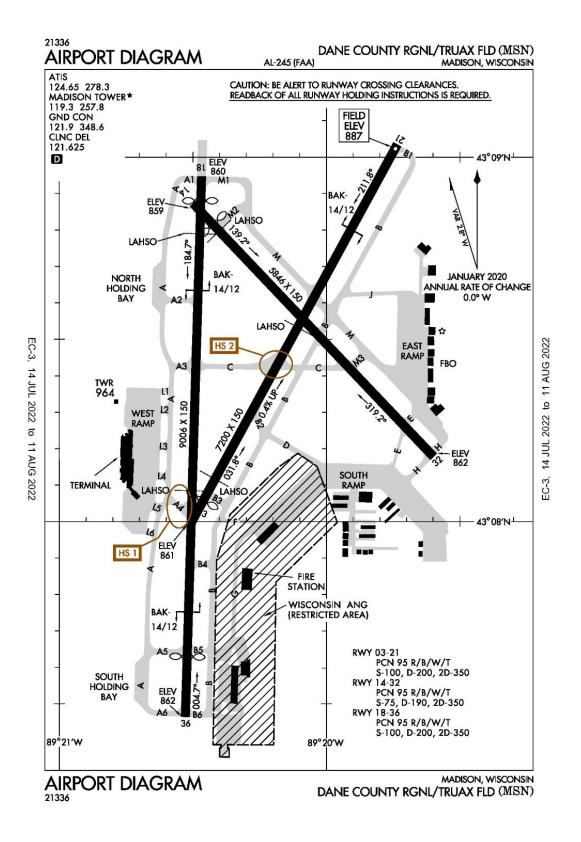
Table 5-1. Runway Specifications

Source: HMMH 2022, FAA 5010 Data. Accessed on August 10, 2022



Figure 5-1. Airport Diagram

Source: MSN and <u>https://www.faa.gov/airports/runway_safety/diagrams/</u>, obtained August 10, 2022



hmmh

5.3 Aircraft Noise and Performance Characteristics

AEDT and NMAP require the use of specific noise and performance data for each aircraft type operating at the Airport. Noise data is in the form of Sound Exposure Level (SEL) at a range of distances (from 200 feet to 25,000 feet) from a particular aircraft with engines at a range of thrust levels. Performance data include thrust, speed and altitude profiles for takeoff and landing operations. The AEDT database contains standard noise and performance data for over 300 different fixed-wing aircraft types, most of which are civilian aircraft. NMAP includes noise data for various military aircraft types, though unlike AEDT, NMAP does not contain inbuilt aircraft performance data. Performance data for modeling of aircraft in NMAP is developed based on data obtained through interviews of aircraft operators. Collectively, the aircraft data in both models will be referred to as aircraft noise and performance (ANP) data.

Within the AEDT database, it is standard for aircraft takeoff or departure profiles to be defined by a range of trip distances identified as "stage lengths." Higher stage lengths (longer trip distances) are associated with a heavier aircraft due to the increase in fuel requirements for the flight. For this Part 150 study, stage lengths are defined using city pair distances, determined by the great-circle distance from the originating airport (MSN) to the planned arrival city.

Aside from identifying the aircraft type in the database, AEDT has STANDARD and International Civil Aviation Organization (ICAO) aircraft flight profiles for takeoffs, landings, and flight patterns or touch-andgo operations. HMMH used STANDARD profiles for all civilian aircraft types in the existing condition. For military aircraft types modeled in NMAP, HMMH used interviews with on-base pilots to develop locally accurate representative profiles that are indicative of how aircraft fly at MSN.

5.4 Annual Aircraft Operations

The FAA organizes aircraft operations into categories per FAA Order 7210.3 "Facility Operation and Administration"; namely Air Carrier (AC), Air Taxi (AT), General Aviation (GA), and Military (ML). AC and AT are commercial categories distinguished by aircraft capacity, while GA includes all non-commercial, non-military operations. FAA personnel at the MSN ATCT provide counts of operations that are reported by FAA's Operations Network (OPSNET) and then used in preparation of the TAF.

The study team obtained flight track and aircraft identification data from Envirosuite for calendar year 2021 that represents civilian (AC, AT, GA) operations. This data was used to develop the existing fleet mix and day/night and modeled flight tracks. The FAA ATCT at MSN is closed between 6 AM and 11 PM. The operations data were compared to the FAA tower counts for the same period. This provided scale factors to adjust the operations data to represent annual conditions.

Preparation of the 2027 civilian operations data are described in the TAF Validation which can be found in Appendix C.

Annual operations for all based military aircraft for the NEM 2022 Existing and 2027 Forecast years were provided by the WIANG and WIARNG. The WIANG is currently in the process of transitioning from a fleet of F-16C multi-role fighter aircraft to the F-35A Lightning II aircraft. As a result of the ongoing F-16C drawdown for transition to the F-35A, the WIANG is currently flying a reduced mission as compared to their standard mission. As this reduced mission is temporary, much like a runway closure for maintenance, the Existing NEM utilizes pre-drawdown F-16C annual aircraft activity based on calendar year 2021.



Once the WIANG reaches full operational capability with the F-35A, its total annual operations would be the same as those for F-16C. However, WIANG conducts a portion of their operations away from MSN each year. The number of at-home operations for WIANG varies from year to year based on deployments and/or detachments to other locations. F-16C operations at MSN were lower than average in 2021 due aircraft deployments. As such, the existing NEM annual operations for F-16C are lower than typical. NEM forecast year activity for the F-35A was based on a historical 15-year annual average of at-home operations for the WIANG flying the F-16C.

Table 5-2 presents the total annual operations for 2022 and 2027 in accordance with the FAA's four categories contained within the TAF, with the aforementioned adjustments.

Sources: envirosuite, FAA, HMMH, Mead & Hunt, Wisconsin Air and Army National Guard								
Year	Air Carrier	Air Taxi	General Aviation	Military	Total			
2022	20,306	7,395	47,735	6,047	81,483			
2027	35 714	6 757	48 852	7 418	98 741			

Table 5-2. Operation Counts by Tower Category

The derivation of the fleet mix utilized existing aircraft operations at MSN and included air carrier, air taxi, general aviation, and itinerant military operations. The operations described below comprise the existing and forecast conditions for submittal of the MSN 2022 NEM update. The aircraft operations data entered into AEDT includes the number of day and night arrivals, departures, and pattern (circuit) operations.

Pattern (circuit) operations are local pattern operations modeled on closed-circuit flight paths, which are flight tracks that depart and turn into a downwind pattern before landing back on the same runway. It should be noted that a "local" operation departs and lands at MSN rather than going to or arriving from another airport, but a local operation is not necessarily a closed-circuit flight path. Any aircraft that arrives and departs from the same airport but uses a different runway end or flies a different path than a unidirectional turn would be considered a "local" operation, but not a closed-circuit flight path. For the purposes of this analysis, all local operations are modeled as circuits. Table 5-3 and Table 5-4 list the modeled annual arrival, departure, circuit, and overall operations by category and aircraft type at MSN for the existing condition. Table 5-5 and Table 5-6 list the same operations information for the forecast condition.

FAA approval is required for the use of non-standard aircraft noise and performance modeling in two categories: (1) Aircraft Substitutions and (2) Non-Standard Profile Substitutions. All modeling used AEDT standard profiles, but one aircraft type operating at MSN, the Piper PA-28 aircraft, did not have a circuit profile available in AEDT. The PA28 AEDT aircraft type was substituted with the AEDT aircraft type GASPV, which is a standard model aircraft for general aviation single-engine piston aircraft with a variable pitch propeller. FAA approval for the substitution is found in Appendix C.



Category	Propulsion Class	ANP Aircraft	Arrivals			Total			
		Туре	Day	Night	Total	Day	Night	Total	
		717200	611	126	737	539	197	737	1,473
		737800	330	110	440	376	63	439	, 879
		757PW	26	99	125	65	60	125	250
		757RR	20	100	120	59	61	120	240
		A300-622R	192	205	398	135	262	398	795
	Jet	A319-131	626	340	966	913	53	966	1,932
Air Carrier		A320-211	98	72	171	100	71	171	341
		A320-271N	170	1	171	168	3	171	343
		CRJ9-ER	4,758	546	5,305	4,850	455	5,304	10,609
		EMB170	336	26	362	331	32	363	725
		EMB175	1,126	233	1,360	1,264	95	1,359	2,719
	Subt	otal	8,294	1,859	10,153	8,801	1,352	10,153	20,306
	Helicopter	EC130	6	3	9	6	3	9	17
	· · ·	CL600	940	13	953	884	69	953	1,906
		CNA55B	454	25	480	447	33	479	959
	Jet	CNA680	442	27	469	453	16	469	938
		EMB14L	710	-	710	709	1	709	1,419
Air Taxi		FAL20	12	6	18	12	6	18	36
		BEC58P	5	1	6	5	1	6	11
	Piston Prop	CNA182	343	3	346	334	12	346	692
		CNA208	411	41	452	294	158	452	904
	Turboprop	SD330	250	6	256	2	254	256	513
	Subtotal		3,573	125	3,698	3,146	552	3,698	7,395
	Helicopter	A109	118	118	237	102	134	237	473
	•	CL600	318	14	332	315	17	332	664
		CL601	192	20	212	204	8	212	424
		CNA525C	854	70	923	777	146	924	1,847
		CNA55B	291	23	314	282	32	314	628
		CNA560U	390	14	404	333	71	404	808
		CNA560XL	269	19	288	267	21	288	576
	Jet	CNA680	397	10	407	388	19	407	813
		CNA750	312	21	334	315	19	334	667
		EMB145	224	78	303	267	36	302	605
		FAL900EX	256	6	262	258	4	261	523
		GIV	258	21	279	263	16	279	557
General		LEAR35	774	83	857	771	86	857	1,714
Aviation		MU3001	189	15	204	192	12	204	408
		BEC58P	1,084	58	1,142	1,016	126	1,142	2,284
		CNA172	3,056	98	3,154	3,025	128	, 3,154	6,307
		CNA182	676	11	687	658	29	687	1,374
	Piston Prop	COMSEP	508	7	515	508	7	515	1,030
		GASEPF	1,662	40	1,703	1,663	40	1,703	3,406
		GASEPV	2,137	61	2,199	2,144	55	2,199	4,398
		PA28	2,428	83	2,511	2,438	74	2,511	5,023
		CNA208	447	42	489	459	30	489	979
	Turboprop	CNA441	306	33	338	295	43	338	677
		DHC6	693	145	838	692	147	838	1,677
	Subt		17,841	1,090	18,931	17,633	1,298	18,931	37,861

Table 5-3. Modeled 2022 Annual Itinerant Operations

Source: HMMH

Category	Propulsion Class	ANP Aircraft	Arrivals			ſ	Total		
		Туре	Day	Night	Total	Day	Night	Total	
	Jet	C17	8	-	8	8	-	8	16
		KC135R	11	-	11	11	-	11	22
Transient		F-18*	71	-	71	71	-	71	142
Military		T-38*	59	-	59	59	-	59	118
	Turboprop	C130	35	2	37	37	-	37	74
	Subtotal		184	2	186	186	0	186	372
	Jet	F-16C*	1,443	42	1,485	1,349	7	1,349	2,841
		F-16C Scramble	-	-	-	140	-	-	140
Based	Turboprop	RC-26*	58	3	61	57	2	59	120
Military		C-26*	156	12	168	156	12	168	336
	Helicopter	UH60A *	1,040	-	1,040	780	260	1,040	2,080
	Subtotal		2,697	57	2,754	2,482	281	2,763	5,517
Grand Total			32,591	3,135	35,726	32,243	3,483	35,726	71,452

Notes:

1. Totals may not match exactly due to rounding

2. Aircraft to be modeled in NMAP are marked with an asterisk (*).

3. Although the guard operates the UH60M variants, NMAP only has noise data for the UH60A.

Table 5-4. Modeled 2022 Annual Local Operations

Source: HMMH

Category	Propulsion Class	ANP Aircraft Type	Day	Night	Total			
		BEC58P	355	17	373			
		CNA172	3,208	59	3,267			
	Distan Duan	CNA182	261	-	261			
	Piston Prop	COMSEP	228	-	228			
Concrel Aviation		GASEPF	2,154	106	2,260			
General Aviation		GASEPV	3,324	63	3,387			
	Turboprop	CNA208	20	-	20			
		CNA441	12	3	15			
		DHC6	56	6	62			
	Subtot	al	9,618	254	9,873			
	Jet	F-16C*	100	-	100			
N 4:1:to w	Turboprop	C-26*	6	-	6			
Military	Helicopter	UH60A*	52	-	52			
	Subtot	al	158	-	158			
Grand Total			9,776	254	10,031			
Votes: 1 Totals may not match exactly due to rounding								

1. Totals may not match exactly due to rounding

2. Aircraft to be modeled in NMAP are marked with an asterisk (*).

3. Although the guard operates the UH60M, NMAP only has noise data for the UH60A.



Category	Propulsion Class	ANP Aircraft		Arrivals			Departures		Total
		Туре	Day	Night	Total	Day	Night	Total	
		737800	1,151	384	1,535	1,315	220	1,535	3,070
		757PW	47	180	227	118	108	226	453
		757RR	36	182	218	107	111	218	435
		A300-622R	349	372	720	246	475	721	1,441
		A319-131	2,187	1,187	3,374	3,189	185	3,374	6,748
Air Carrier	Jet	A320-211	343	253	596	348	248	595	1,191
		A320-271N	595	4	599	588	11	599	1,198
		CRJ9-ER	4,904	563	5,467	4,998	469	5,467	10,934
		EMB170	347	27	373	341	33	374	747
		EMB175	3,933	815	4,749	4,415	333	4,748	9,497
	Subt	otal	13,892	3,965	17,857	15,665	2,192	17,857	35,714
	Helicopter	EC130	9	4	13	8	4	13	25
		CL600	407	5	412	383	30	412	825
	Jet	CNA55B	662	37	699	651	48	699	1,398
	Jer	CNA680	644	39	684	660	23	683	1,367
Air Taxi		FAL20	18	8	26	18	8	26	52
AIFTAXI	Piston Prop	BEC58P	7	<1	8	7	1	8	16
		CNA182	500	5	505	487	18	504	1,009
	Turboprop	CNA208	598	60	659	429	230	659	1,317
	тагроргор	SD330	365	9	374	3	371	374	748
	Subt	otal	3,210	169	3,379	2,646	732	3,379	6,757
	Helicopter	A109	121	121	242	105	137	242	484
		CL600	326	14	340	322	18	340	680
		CL601	197	20	217	209	8	217	434
		CNA525C	874	71	945	795	150	945	1,890
		CNA55B	298	24	321	288	33	322	643
		CNA560U	400	14	413	341	73	413	827
		CNA560XL	275	19	295	273	22	294	589
	Jet	CNA680	406	10	416	397	19	416	832
		CNA750	320	22	341	322	19	342	683
		EMB145	229	80	310	273	37	310	619
		FAL900EX	261	6	267	264	4	268	535
General		GIV	264	21	285	269	16	285	570
Aviation		LEAR35	792	85	877	789	88	877	1,754
		MU3001	193	16	209	197	12	209	418
		BEC58P	1,110	59	1,169	1,040	129	1,169	2,338
		CNA172	3,127	100	3,227	3,096	131	3,227	6,455
		CNA182	692	11	703	673	29	703	1,406
	Piston Prop	COMSEP	520	7	527	520	7	527	1,053
		GASEPF	1,702	41	1,743	1,702	41	1,743	3,486
		GASEPV	2,188	63	2,251	2,195	56	2,251	4,501
		PA28	2,485	85	2,570	2,495	76	2,570	5,140
		CNA208	458	43	501	469	31	501	1,001
	Turboprop	CNA441	313	33	346	302	44	346	693
		DHC6	710	149	858	708	150	858	1,716
	Subt	otal	18,259	1,114	19,374	18,045	1,328	19,374	38,747

Table 5-5. Modeled 2027 Annual Itinerant Operations

Source: HMMH

Category	Propulsion Class	ANP Aircraft	Arrivals			I	Total		
		Туре	Day	Night	Total	Day	Night	Total	
	Jet	F-18*	71	-	71	71	-	71	142
	[T-38*	59	-	59	59	-	59	118
Transient		C17	8	-	8	8	-	8	16
Military		KC135R	11	-	11	11	-	11	22
	Turboprop	C130	35	2	37	37	-	37	74
	Subtotal		184	2	186	186	-	186	372
	Jet	F-35A*	2,054	47	2,101	1,897	12	1,909	4,010
Based		F-35A Scramble	-	-	-	186	6	192	192
Military	Turboprop	C-26*	156	12	168	156	12	168	336
	Helicopter	UH60A*	900	300	1,200	1,190	10	1,200	2,400
	Subt	Subtotal		359	3,469	3,429	40	3,469	6,938
Grand Total		38,655	5,609	44,265	39,971	4,292	44,265	88,529	

otes:

1. Totals may not match exactly due to rounding

2. Aircraft to be modeled in NMAP are marked with an asterisk (*).

3. Although the guard operates the UH60M variants, NMAP only has noise data for the UH60A.

Table 5-6. Modeled 2027 Annual Local Operations

Source: HMMH

Category	Propulsion Class	ANP Aircraft Type	Day	Night	Total
		BEC58P	364	18	381
		CNA172	3,283	60	3,343
	Diston Bron	CNA182	267	-	267
C	Piston Prop	COMSEP	234	-	234
General Aviation		GASEPF	2,205	108	2,313
		GASEPV	3,402	64	3,466
		CNA208	21	-	21
	Turboprop	CNA441	12	3	15
		DHC6	58	6	64
	Subtotal		9,846	259	10,104
	Jet	F-35A*	50	-	50
Military	Turboprop	C-26*	6	-	6
	Helicopter	UH60A*	52	-	52
	Subtotal		108	-	10
	Grand Total			259	10,212

1. Totals may not match exactly due to rounding

2. Aircraft to be modeled in NMAP are marked with an asterisk (*).

3. Although the guard uses UH60M variants, NMAP only has noise information for the UH60A.



5.5 Runway Use

The primary factor affecting runway use at airports is weather; specifically, the wind direction and speed. An additional factor that may affect runway use includes the position of airport facilities, including passenger terminals, general aviation ramps, fixed based operators, and other unique factors related to an airport's configuration relative to the position and direction of the runways.

The 2021 aircraft operations data obtained as part of this Study was used to compile runway use tables for civilian operations. For military operations, HMMH verified runway use information from the USAF F-35 EIS with on-base subject matter experts to compile runway use tables. HMMH categorized this information by arrival, departure, or circuits, as well as day and night. HMMH separated the data by category as well as engine type (i.e., jet, piston prop, turboprop) since these categories of aircraft types may use the runways differently. Figure 5-2, Figure 5-3, and Table 5-7 on the following pages present the runway use rates used to model the aircraft operations in the noise models. There are no known changes to the airport configuration or any known changes to aircraft flight procedures during the five-year forecast period of this Part 150 Study, and as such, the same runway utilization rates were used for both 2022 and 2027.

Figure 5-2 presents runway use rates used for various categories of Civilian operations in the AEDT model: all arrivals, day arrivals, night arrivals, all departures, day departures, and night departures. Figure 5-3 presents runway use rates used for Military operations in the NMAP model: jet arrivals, jet departures, jet departures (scrambles), turboprop arrivals, turboprop departures, and all circuits.

All civilian helicopters operate off of helicopter pad H-1. Military helicopter operations occur off the Taxiway Bravo 5 helicopter pad and the ANG helicopter pad located at the southern edge of the ANG aircraft apron. The military helicopters use the ANG pad approximately 65 percent of the time and the Taxiway Bravo 5 pad 35 percent of the time.



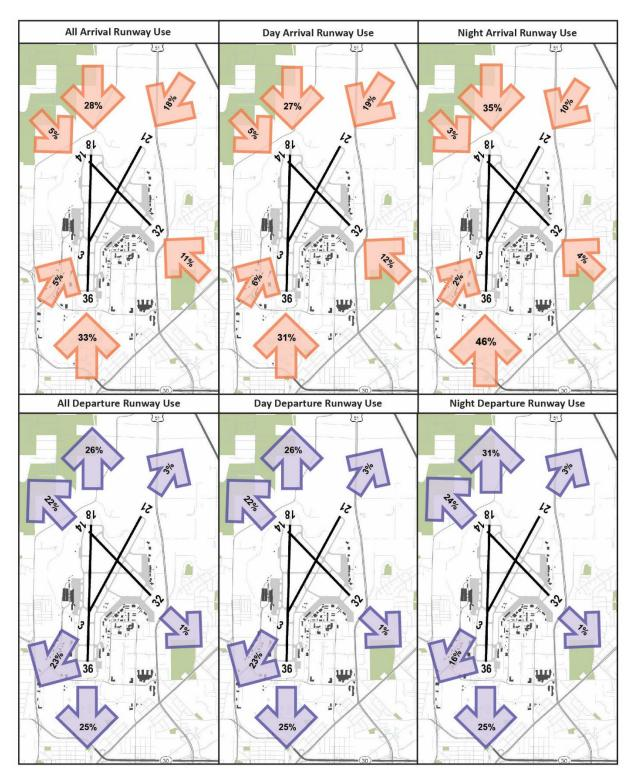


Figure 5-2. AEDT Runway Use



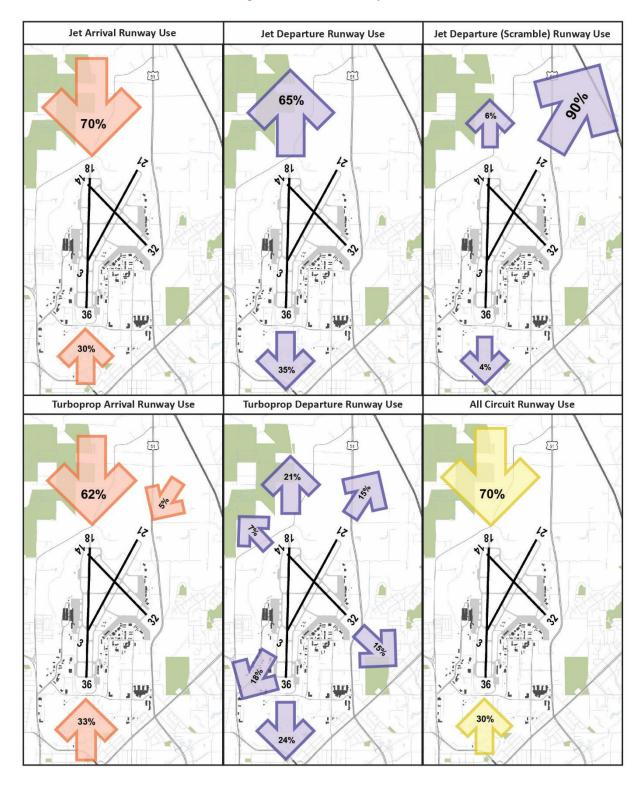


Figure 5-3. NMAP Runway Use



Table 5-7. Runway Utilization	for Fixed-Wing Aircraft
-------------------------------	-------------------------

Source: HMMH, Envirosuite, Wisconsin Air National Guard

Catogory	Dropulsion Class	Operation Type	Time of Day			Run	way			Total
Category	Propulsion Class	Operation Type	Time of Day	3	14	18	21	32	36	Total
Air Carrier	Jet	Arrivals	Day	1%	-	45%	5%	<1%	48%	100%
			Night	<1%	-	42%	5%	<1%	53%	100%
		Departures	Day	2%	<1%	47%	3%	<1%	47%	100%
		•	Night	2%	<1%	41%	3%	7%	47%	100%
Air Taxi	Jet	Arrivals	Day	4%	6%	28%	16%	7%	39%	100%
			Night	7%	13%	16%	15%	10%	39%	100%
		Departures	Day	2%	<1%	27%	23%	20%	28%	100%
		•	Night	2%	1%	19%	22%	28%	27%	100%
	Piston Prop	Arrivals	Day	9%	8%	8%	33%	31%	10%	100%
	•		Night	15%	23%	8%	31%	-	23%	100%
	-	Departures	Day	3%	3%	1%	42%	45%	5%	100%
			Night	-	13%	-	33%	47%	7%	100%
	Turboprop	Arrivals	Day	6%	19%	9%	29%	27%	9%	100%
	landoprop	Annuas	Night	7%	16%	12%	38%	10%	17%	100%
	-	Departures	Day	4%	1%	3%	31%	44%	17%	100%
		Departures	Night	3%	3%	3%	32%	44%	13%	100%
General Aviation	Jet	Arrivals	Day	3 <i>%</i>	5 <i>%</i>	19%	24%	12%	31%	100%
General Aviation	Jet	Allivais	Night	8% 6%	6%	26%	18%	5%	40%	100%
	-	Departures	-	5%	<1%		45%	41%		100%
		Departures	Day	5% 4%	<1%	3% 5%	45% 38%	41%	6% 5%	100%
	Diston Dron	A ##1: 40 lo	Night							
	Piston Prop	Arrivals	Day	10%	8%	9%	34%	30%	8%	100%
			Night	7%	14%	9%	27%	33%	10%	100%
		Departures	Day	5%	3%	2%	44%	44%	3%	100%
	-	e t 1:	Night	4%	3%	3%	41%	44%	5%	100%
		Circuits	Day	4%	3%	2%	44%	45%	2%	100%
			Night	5%	-	-	35%	55%	5%	100%
	Turboprop	Arrivals	Day	10%	13%	9%	28%	25%	14%	100%
			Night	7%	18%	17%	35%	12%	12%	100%
		Departures	Day	7%	2%	2%	40%	46%	3%	100%
			Night	4%	-	4%	25%	65%	3%	100%
		Circuits	Day	-	43%	-	14%	29%	14%	100%
			Night	-	0%	-	-	50%	50%	100%
Military	Jet	Arrivals	Day	-	3%	68%	-	-	29%	100%
(Transient)		Departures	Day	-	0%	69%	-	-	31%	100%
	Turboprop	Arrivals	Day	-	13%	30%	7%	-	50%	100%
			Night	-	-	50%	0%	-	50%	100%
		Departures	Day	5%	-	20%	20%	20%	35%	100%
Military (Based)	Jet	Arrivals	Day	-	-	70%	-	-	30%	100%
			Night	-	-	70%	-	-	30%	100%
		Departures	Day	-	-	35%	-	-	65%	100%
			Night	-	-	35%	-	-	65%	100%
		Departures	Day	90%	-	4%	-	-	6%	100%
		(Scrambles)	Night	90%	-	4%	-	-	6%	100%
	ļ Ē	Circuits	Day	-	-	70%	-	-	30%	100%
			Night	-	-	70%	-	-	30%	100%
	Turboprop	Arrivals	Day	-	-	62%	5%	-	33%	100%
			Night	-	-	62%	5%	-	33%	100%
		Departures	Day	15%	15%	24%	18%	7%	21%	100%
			Night	15%	15%	24%	18%	7%	21%	100%
		Circuits	Day		-	70%	- 10/0	-	30%	100%
	1	CII CUILĂ				1 / U / 0			1 0/0	1 100/0

Note: Totals may not match exactly due to rounding



5.6 Aircraft Flight Tracks

The model flight tracks for 2022 and 2027 were developed from the Envirosuite data for civilian operations and from the USAF F-35 EIS for military operations, including some minor updates based on data provided by the Air and Army National Guard. No change in flight tracks or flight track usage is expected within the five years of this Study timeline.

For civilian operations, HMMH used an industry-standard method to develop model tracks that entails analyzing a full year of flight tracks and aircraft identification for MSN by splitting the flight tracks into similar and manageable groups. The standard procedure separates tracks by operation type, (i.e., arrival, departure, circuit) and runway end, aircraft type (i.e., jet, piston prop, turboprop, helicopter) and destination/direction. HMMH analyzed flight tracks with the same operation type, runway end, and destination direction for similar geometry and this resulted in the final radar track bundles used to create model tracks. Civilian aircraft departing MSN fly to destinations within the United States in all four compass directions. As such, aircraft departing on any of the six runways will turn to a given destination: south, west, north, or east. Depending on the final destination of aircraft, flight tracks with similar geometry. Because of this consistency seen in the data, geometrically similar groups with similar destination dispersions are modeled using a 'backbone' track and one, two, or three 'dispersion' sub tracks on either side of the backbone, for three, five, or seven total tracks (e.g., one backbone and two, four, or six sub tracks).

To graphically depict the model flight track development, a series of figures were generated for this report. The figures were developed using the above-described methodology and follow industry best practices. Figures 5-4 through 5-14 depict all model tracks for both civilian and military aircraft and helicopters. All figures include a Flight Track Analysis boundary that is created by generating points 30,000 feet from the end of reach Runway end, and then connecting them via the radius of a circle from point to point. For MSN, there are six runway ends, so there are six points that were used to generate the Flight Track Analysis Boundary. This methodology is required by Part 150.²³ All model track bundles developed as part of this process and the assigned model percent usage are shown in Table 5-8 through 5-14 and were used for both 2022 and 2027. In these tables a "Track Group" refers to a unique bundle that includes a backbone track and its corresponding dispersion tracks.

On the following pages, a series of data tables corresponds with the flight track figures. The purpose of these tables is to describe the modeled flight track usage inputs. Table 5-8 presents the flight track use for all civilian jet and transient military jet arrivals and departures modeled with AEDT. The arrivals tracks identified in Table 5-8 are depicted in Figure 5-4. The departure tracks identified in Table 5-8 are depicted in Figure 5-5. Table 5-9 presents the flight track use for all military jet arrivals and departures modeled with NMAP. The arrivals tracks identified in Table 5-9 are depicted in Figure 5-9 are depicted in Figure 5-9 are depicted in Figure 5-9. The departure tracks identified in Table 5-9 are depicted in Figure 5-8. Note that only based military fighter aircraft are modeled using the overhead break arrival tracks, Tracks 18A5 through 18A10 and 36A6 through 36A11. The overhead break arrivals occur both to the east and west side of Runway 18/36, with approximately 80 percent occurring to the west and 20 percent to the east regardless of operating runway.

Table 5-10 presents the flight track use for all civilian propeller and military transient turboprop arrivals and departures modeled with AEDT. The arrivals tracks identified in Table 5-10 are depicted in Figure 5-4. The departure tracks identified in are depicted in Figure 5-5. Table 5-11 presents the flight track use for all civilian local circuits which were modeled in AEDT. The circuit tracks identified in Table 5-11 are

²³ 14 CFR Part 150 Section A150.103(b)(1)



depicted in Figure 5-6. Table 5-12 presents the flight track use for all military circuits which were modeled in NMAP. The circuit tracks identified in Table 5-12 are depicted in Figure 5-9 NMAP Modeled Circuit Flight Tracks and Figure 5-14. NMAP-Modeled Helicopter Circuit Flight Tracks. Table 5-13 presents the flight track use for all civilian helicopters which were modeled in AEDT. Very few civilian helicopters operate annually at MSN, therefore the tracks used for the WIARNG were applied to the civilian helicopter pad. The arrival tracks identified in Table 5-13 are depicted Figure 5-10. The departure tracks identified in Table 5-13 are depicted in Figure 5-11. Table 5-14 presents the flight track use for all military helicopter arrivals and departures modeled with NMAP. The arrivals tracks identified in Table 5-14 are depicted in Figure 5-12. The departure tracks identified in Table 5-14 are depicted in Figure 5-13.

Operation	2	Track Create	All Country	atomat	Or an and Andretten	Transformer Balling and
Туре	Runway	Track Group	Air Carrier	AirTaxi	General Aviation	Transient Military
		A03J01	35%	35%	27%	-
	2	A03J02	7%	27%	23%	-
	2	A03J03	11%	21%	26%	-
	3	A03J04	15%	13%	18%	-
		A03J05	2%	4%	6%	-
		Subtotal	100%	100%	100%	0%
		A14J01	-	67%	65%	-
		A14J02	-	13%	15%	-
		A14J03	-	3%	2%	-
		A14J04	-	8%	7%	-
	14	A14J05	-	2%	5%	-
		A14J06	-	7%	5%	-
		A14M01	-	-	-	100%
		Subtotal	0%	100%	100%	100%
		A18J01	4%	2%	5%	-
		A18J02	14%	4%	12%	-
		A18J03	23%	16%	37%	-
		A18J04	6%	4%	8%	-
	18	A18J05	22%	7%	16%	-
		A18J06	31%	67%	22%	-
		A18M01	-	-	-	100%
		Subtotal	100%	100%	100%	100%
Arrivals		A21J01	2%	2%	2%	-
		A21J02	8%	9%	6%	-
		A21J03	4%	6%	5%	-
		A21J04	7%	4%	8%	-
	21	A21J05	4%	2%	5%	-
		A21J06	20%	17%	35%	-
		A21J07	48%	54%	29%	-
		A21J08	7%	6%	10%	-
		Subtotal	100%	100%	100%	0%
		A32J01	-	4%	10%	-
		A32J02	30%	13%	12%	_
	32	A32J03	10%	15%	15%	_
	52	A32J04	60%	68%	63%	-
		Subtotal	100%	100%	100%	0%
		A36J01	2%	1%	4%	0/6
		A36J02	12%	7%	16%	-
		A36J02	2%	2%	6%	-
		A36J04	26%	53%	19%	-
	36	A36J04 A36J05	28%	21%	31%	-
	50	A36J05				-
		A36J06 A36J07	27%	12%	18%	-
			4%	3%	6%	
		A36M01	-	-	-	100%
		Subtotal	100%	100%	100%	100%

Table 5-8. AEDT-Modeled Itinerant Jet Model Track Utilization Source: HMMH, Envirosuite



Operation	Runway	Track Group	Air Carrier	AirTaxi	General Aviation	Transient Military
Туре	Kullway	Track Group			General Aviation	
		D03J01	5%	2%	7%	-
		D03J02	15%	20%	15%	-
		D03J03	11%	12%	20%	-
	3	D03J04	1%	4%	<1%	-
		D03J05	40%	35%	42%	-
		D03J06	29%	27%	14%	-
		Subtotal	100%	100%	100%	0%
		D14J01	50%	62%	58%	-
	14	D14J02	50%	19%	21%	-
	14	D14J03	-	19%	21%	-
		Subtotal	100%	100%	100%	0%
		D18J01	1%	<1%	6%	-
		D18J02	27%	21%	23%	-
		D18J03	7%	6%	15%	-
		D18J04	9%	<1%	3%	-
		D18J05	9%	2%	13%	-
		D18J06	7%	6%	6%	-
		D18J07	4%	2%	9%	-
	10	D18J08	3%	2%	3%	-
	18	D18J09	6%	5%	3%	-
		D18J10	<1%	<1%	1%	-
		D18J11	<1%	<1%	-	-
		D18J12	4%	3%	<1%	-
		D18J13	6%	3%	8%	-
_ .		D18J14	16%	50%	8%	-
Departures		D18M01	-	-	-	100%
		Subtotal	100%	100%	100%	100%
		D21J01	<1%	<1%	<1%	-
		D21J02	6%	4%	5%	-
		D21J03	4%	6%	9%	-
		D21J04	6%	9%	13%	-
		D21J05	3%	13%	9%	-
	21	D21J06	10%	7%	9%	-
		D21J07	29%	17%	11%	-
		D21J08	5%	3%	4%	-
		D21J09	35%	33%	33%	-
		D21J10	3%	10%	7%	-
		Subtotal	100%	100%	100%	0%
		D32J01	1%	8%	6%	-
		D32J02	15%	40%	33%	-
		D32J03	48%	8%	10%	-
		D32J04	1%	1%	2%	-
		D32J05	1%	7%	5%	-
		D32J06	-	6%	11%	-
	32	D32J07	2%	8%	11%	-
		D32J08	5%	7%	5%	-
		D32J09	<1%	6%	6%	-
		D32J10	4%	4%	4%	-
		D32J10	22%	7%	8%	-
		Subtotal	100%	100%	100%	0%

Operation Type	Runway	Track Group	Air Carrier	AirTaxi	General Aviation	Transient Military
		D36J01	10%	6%	4%	-
		D36J02	5%	1%	5%	-
		D36J03	11%	9%	25%	-
		D36J04	6%	<1%	4%	-
		D36J05	8%	<1%	6%	-
Departures	36	D36J06	3%	5%	3%	-
		D36J07	23%	48%	13%	-
		D36J08	31%	26%	37%	-
		D36J09	3%	3%	3%	-
	D36M01	-	-	-	100%	
		Subtotal	100%	100%	100%	100%



Туре	Operation Type	Runway/Pad	Track Group	Usage Percent
			18A10	3%
			18A2	56%
			18A5	12%
			18A6	12%
		18	18A7	12%
			18A8	3%
			18A9	3%
			Subtotal	100%
			36A10	11%
	Arrival		36A10	11%
			36A2	29%
			36A3	29%
			36A4	29%
		36		-
			36A6	3%
Jet			36A7	3%
			36A8	3%
			36A9	11%
			Subtotal	100%
		03	03D3	100%
			Subtotal	100%
			18D1	40%
			18D2	1%
		18	18D5	5%
	Departure		18D6	55%
	Departure		Subtotal	100%
			36D1	50%
			36D2	46%
		36	36D5	1%
			36D6	3%
			Subtotal	100%
			18A2	60%
		18	18A3	40%
			Subtotal	100%
	Arrival	21	21A2	100%
		21	Subtotal	100%
		20	36A3	100%
		36	Subtotal	100%
		02	03D1	100%
		03	Subtotal	100%
			14D1	100%
		14	Subtotal	100%
Turboprop			18D1	19%
		10	18D2	19%
		18	18D5	62%
			Subtotal	100%
	Departure		21D1	100%
		21	Subtotal	100%
			32D1	100%
		32	Subtotal	100%
		<u> </u>	36D1	41%
			36D2	41%
		36	36D2 36D6	18%
			Subtotal	
	I		Sublotai	100%

Table 5-9. Military NMAP-Modeled Itinerant Fixed-Wing Model Track Utilization Source: HMMH, USAF F-35 EIS, Wisconsin Air National Guard



Oursetter							
Operation Type	Runway	Track Group	Air	Тахі	General A	viation	Military
Type			Piston Prop	Turbo prop	Piston Prop	Turboprop	Turboprop
		A03P01	3%	-	6%	3%	-
		A03P02	6%	7%	8%	6%	-
		A03P03	9%	13%	8%	8%	-
		A03P04	32%	38%	29%	37%	-
	3	A03P05	9%	2%	11%	21%	-
		A03P06	12%	2%	7%	4%	-
		A03P07	27%	4%	22%	10%	-
		A03P08	3%	33%	8%	11%	-
		Subtotal	100%	100%	100%	100%	0%
		A14M01	-	-	-	-	100%
		A14P01	8%	70%	9%	10%	-
		A14P02	41%	23%	50%	69%	-
		A14P03	13%	1%	14%	13%	-
	14	A14P04	13%	<1%	7%	<1%	-
		A14P05	7%	4%	6%	3%	-
		A14P06	4%	-	6%	<1%	-
		A14P07	13%	<1%	8%	4%	-
		Subtotal	100%	100%	100%	100%	100%
		A18M01	-	-	-	-	100%
		A18P01	45%	90%	44%	67%	-
		A18P02	14%	3%	16%	11%	-
		A18P03	14%	3%	8%	2%	-
	18	A18P04	7%	-	17%	5%	-
		A18P05	14%	1%	8%	9%	-
Arrivals		A18P06	3%	-	4%	2%	-
		A18P07	3%	3%	3%	4%	-
		Subtotal	100%	100%	100%	100%	100%
		A21M01	-	-	-	-	100%
		A21P01	15%	38%	13%	9%	-
		A21P02	17%	15%	21%	40%	-
		A21P03	2%	14%	4%	4%	-
		A21P04	36%	6%	31%	21%	-
	21	A21P05	1%	1%	3%	<1%	-
		A21P06	12%	3%	7%	5%	-
		A21P07	-	1%	3%	<1%	
		A21P08	7%	16%	11%	14%	-
		A21P09	2%	3%	2%	<1%	-
		A21P10	8%	4%	4%	5%	-
		Subtotal	100%	100%	100%	100%	100%
		A32P01	39%	29%	36%	46%	-
		A32P02 A32P03	15%	10%	14%	8% 14%	-
		A32P03 A32P04	11% 14%	43% 3%	13% 14%	14% 10%	-
		A32P04 A32P05	3%	3% 2%	4%	2%	-
	32	A32P05 A32P06	5%	2% 1%	4%	6%	-
	52	A32P06 A32P07	5%	1% <1%	4%	2%	-
		A32P07 A32P08	3%	<1% 1%	4% 5%	2% 7%	-
			2%	8%	3%	2%	-
		A32P09 A32P10	2% 5%	2%	3%	2% 5%	-
		Subtotal	100%	100%	100%	100%	
	I	JUDIOLAI	100%	100%	100%	100%	0%

Table 5-10. AEDT-Modeled Itinerant Non-Jet Fixed-Wing Model Track Utilization Source: HMMH, Envirosuite



Operation	Runway	Track Group	Air 1	Гахі	General Av	viation	Military	
Туре			Piston Turbo		Piston Prop	Turboprop	Turboprop	
			Prop	prop	riston rop	Turboprop		
		A36M01	-	-	-	-	100%	
		A36P01	49%	52%	44%	46%	-	
		A36P02	11%	3%	14%	8%	-	
		A36P03	5%	10%	8%	7%	-	
	36	A36P04	13%	1%	8%	4%	-	
		A36P05	5%	14%	8%	14%	-	
		A36P06	8%	3%	11%	13%	-	
		A36P07	3%	10%	2%	4%	-	
		A36P08	5%	7%	5%	4%	-	
		Subtotal	100%	100%	100%	100%	100%	
		D03M01	-	-	-	-	100%	
		D03P01	18%	23%	3%	5%	-	
		D03P02	9%	24%	25%	36%	-	
		D03P03	-	15%	15%	5%	-	
	3	D03P04	9%	10%	11%	2%	-	
	5	D03P05	9%	14%	16%	23%	-	
		D03P06	36%	-	16%	18%	-	
		D03P07	9%	9%	8%	7%	-	
		D03P08	9%	4%	5%	4%	-	
		Subtotal	100%	100%	100%	100%	100%	
		D14P01	24%	6%	27%	50%	-	
		D14P02	37%	42%	14%	-	-	
		D14P03	8%	6%	23%	17%	-	
	14	D14P04	-	35%	7%	8%	-	
		D14P05	16%	-	10%	8%	-	
		D14P06	16%	12%	20%	17%	-	
		Subtotal	100%	100%	100%	100%	0%	
		D18M01	-	-	-	-	100%	
		D18P01	-%	53%	33%	5%	-	
Departures		D18P02	50%	14%	17%	25%	-	
	18	D18P03	25%	-	19%	30%	-	
	10	D18P04	-	18%	1%	10%	-	
		D18P05	-	5%	13%	25%	-	
		D18P06	25%	9%	17%	5%	-	
		Subtotal	100%	100%	100%	100%	100%	
		D21M01	-	-	-	-	100%	
		D21P01	6%	52%	10%	5%	-	
		D21P02	18%	5%	15%	7%	-	
		D21P03	18%	13%	20%	28%	-	
		D21P04	13%	3%	11%	6%	-	
		D21P05	5%	4%	6%	11%	-	
	21	D21P06	7%	3%	6%	7%	-	
		D21P07	2%	3%	7%	7%	-	
		D21P08	10%	2%	8%	16%	-	
		D21P09	9%	3%	10%	7%	-	
		D21P10	8%	2%	4%	3%	-	
		D21P11	5%	10%	4%	4%	-	
		Subtotal	100%	100%	100%	100%	100%	

Operation Type	Runway	Track Group	Air Taxi		General Av	viation	Military	
			Piston Prop	Turbo prop	Piston Prop	Turboprop	Turboprop	
		D32M01	-	-	-	-	100%	
		D32P01	13%	22%	7%	7%	-	
		D32P02	9%	7%	11%	20%	-	
		D32P03	2%	<1%	5%	3%	-	
		D32P04	21%	10%	15%	19%	-	
		D32P05	10%	3%	11%	2%	-	
	32	D32P06	4%	12%	8%	2%	-	
		D32P07	8%	3%	8%	9%	-	
		D32P08	19%	6%	18%	24%	-	
		D32P09	6%	3%	8%	8%	-	
Departures		D32P10	4%	3%	5%	5%	-	
		D32P11	3%	32%	4%	3%	-	
		Subtotal	100%	100%	100%	100%	100%	
		D36M01	-	-	-	-	100%	
36		D36P01	11%	84%	6%	7%	-	
	D36P02	6%	-	17%	18%	-		
	D36P03	24%	4%	25%	41%	-		
		D36P04	53%	9%	41%	19%	-	
		D36P05	6%	3%	11%	15%	-	
		Subtotal	100%	100%	100%	100%	100%	

Operation Type	Runway	Track Group	General Aviation	
			Piston Prop	Turboprop
	3	C03P01	32%	-
		C03P02	68%	-
		Subtotal	100%	0%
	14	C14P01	33%	33%
		C14P02	67%	67%
		Subtotal	100%	100%
	18	C18P01	33%	-
		C18P02	67%	-
Circuits		Subtotal	100%	0%
	21	C21P01	91%	100%
		C21P02	9%	-
		Subtotal	100%	100%
	32	C32P01	87%	100%
		C32P02	13%	-
		Subtotal	100%	100%
	36	C36P01	79%	100%
		C36P02	21%	-
		Subtotal	100%	100%
Note: Totals may	not match	exactly due to r	ounding	

Table 5-11. AEDT-Modeled Local Fixed-Wing Model Track Utilization Source: HMMH, Envirosuite

Table 5-12. NMAP-Modeled Local Military Model Track Utilization

Source: HMMH, USAF F-35 EIS, Wisconsin Air and Army National Guard

Туре	Runway	Track Group	Usage Percentage
Helo	18	18C2	100%
		Subtotal	100%
	36	36C2	100%
		Subtotal	100%
Jet	18	18C1	100%
		Subtotal	100%
	36	36C1	100%
		Subtotal	100%
Turboprop	18	18C1	100%
		Subtotal	100%
	20	36C1	100%
	36	Subtotal	100%



Operation Type	Runway	Track Group	Air Taxi	General Aviation
Arrivals	H1	AH1H01	25%	25%
		AH1H02	12%	12%
		AH1H03	12%	12%
		AH1H04	25%	25%
		AH1H05	25%	25%
		Subtotal	100%	100%
Departures	H1	DH1H01	13%	13%
		DH1H02	30%	30%
		DH1H03	13%	13%
		DH1H04	30%	30%
		DH1H05	13%	13%
		Subtotal	100%	100%
Note: Totals may not match exactly due to rounding				

Table 5-13. AEDT-Modeled Itinerant Civilian Helicopter Model Track Utilization Source: HMMH, USAF F-35 EIS, Wisconsin Army National Guard

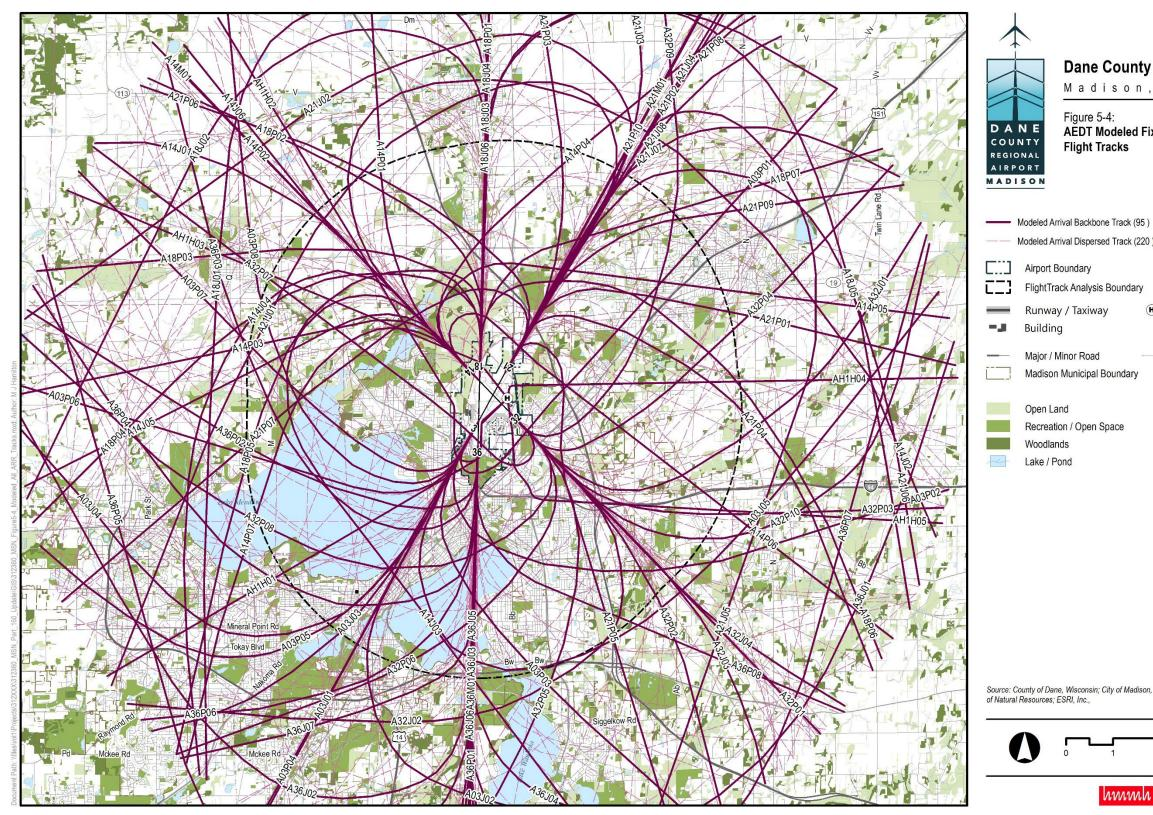
 Table 5-14. NMAP-Modeled Military Itinerant Helicopter Model Track Utilization

 Source: HMMH, USAF F-35 EIS, Wisconsin Army National Guard

Operation Type	Runway/Pad	Track Group	Usage Percent
Arrival	ANG Pad (180°	18HA1	12.5%
	heading)	18HA2	25%
		36HA1	12.5%
	ANG Pad (360° heading)	36HA2	25%
	neaung)	36HA3	25%
		Subtotal	100%
	Taxiway Bravo (180°	18BHA1	12.5%
	heading)	18BHA2	25%
		36HA1	25%
	Taxiway Bravo (360° heading)	36HA2	25%
	neaung)	36HA3	12.5%
		Subtotal	100%
		18HD1	13%
Departure	ANG Pad (180° heading)	18HD2	30%
	neaung)	18HD3	13%
	ANG Pad (360°	36HD1	13%
	heading)	26HD2	30%
		Subtotal	100%
	T . D (100)	18BHD1	13%
	Taxiway Bravo (180° heading)	18BHD2	30%
	incauing)	18BHD3	13%
	Taxiway Bravo (360°	36BHD1	13%
	heading)	36BHD2	30%
		Subtotal	100%



Figure 5-4. AEDT-Modeled Fixed-Wing Arrival Flight Tracks







Dane County Regional Airport

Madison, Wisconsin



Modeled Arrival Dispersed Track (220) Airport Boundary FlightTrack Analysis Boundary Runway / Taxiway Helicopter Pad Building — Major / Minor Road Railroad Madison Municipal Boundary

Open Land Recreation / Open Space Woodlands Lake / Pond

Source: County of Dane, Wisconsin; City of Madison, Wisconsin; Wisconsin Department of Natural Resources; ESRI, Inc.,

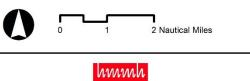
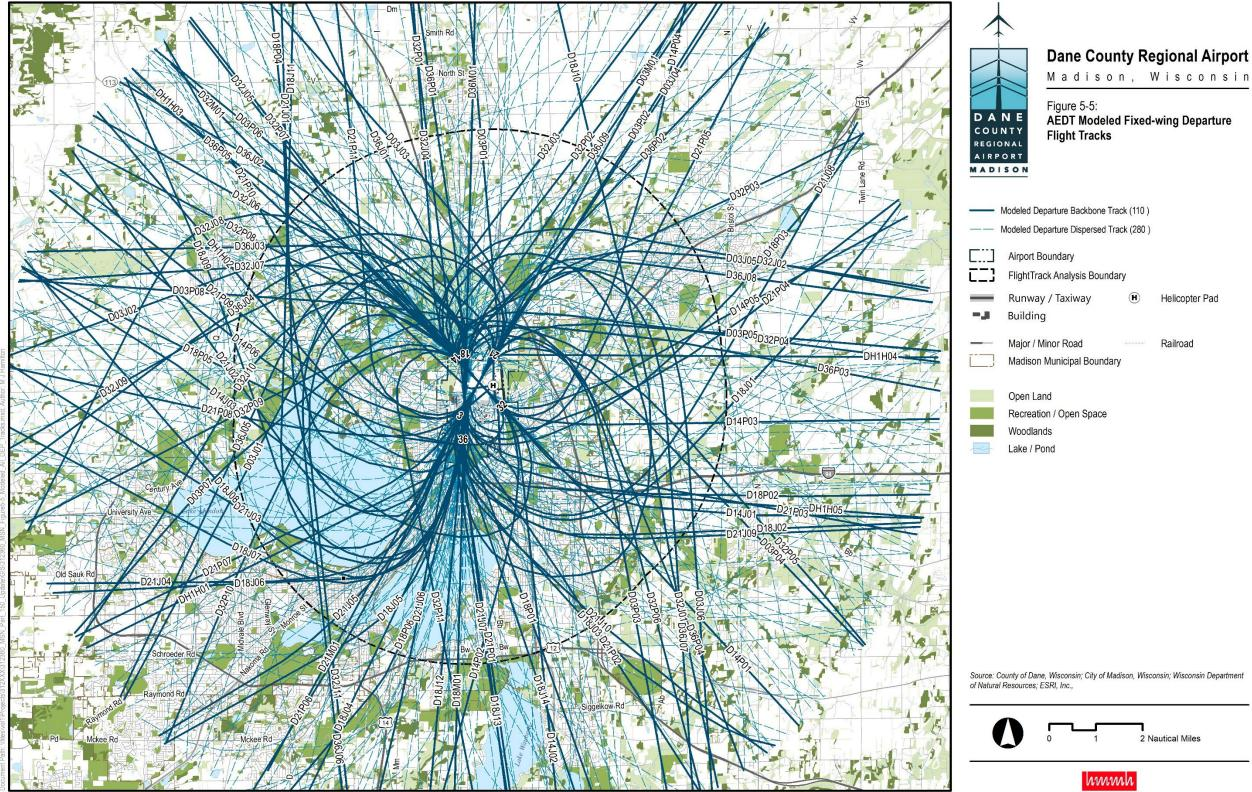




Figure 5-5. AEDT-Modeled Fixed-Wing Departure Flight Tracks







Dane County Regional Airport



Figure 5-6. AEDT-Modeled Fixed-Wing Circuit Flight Tracks

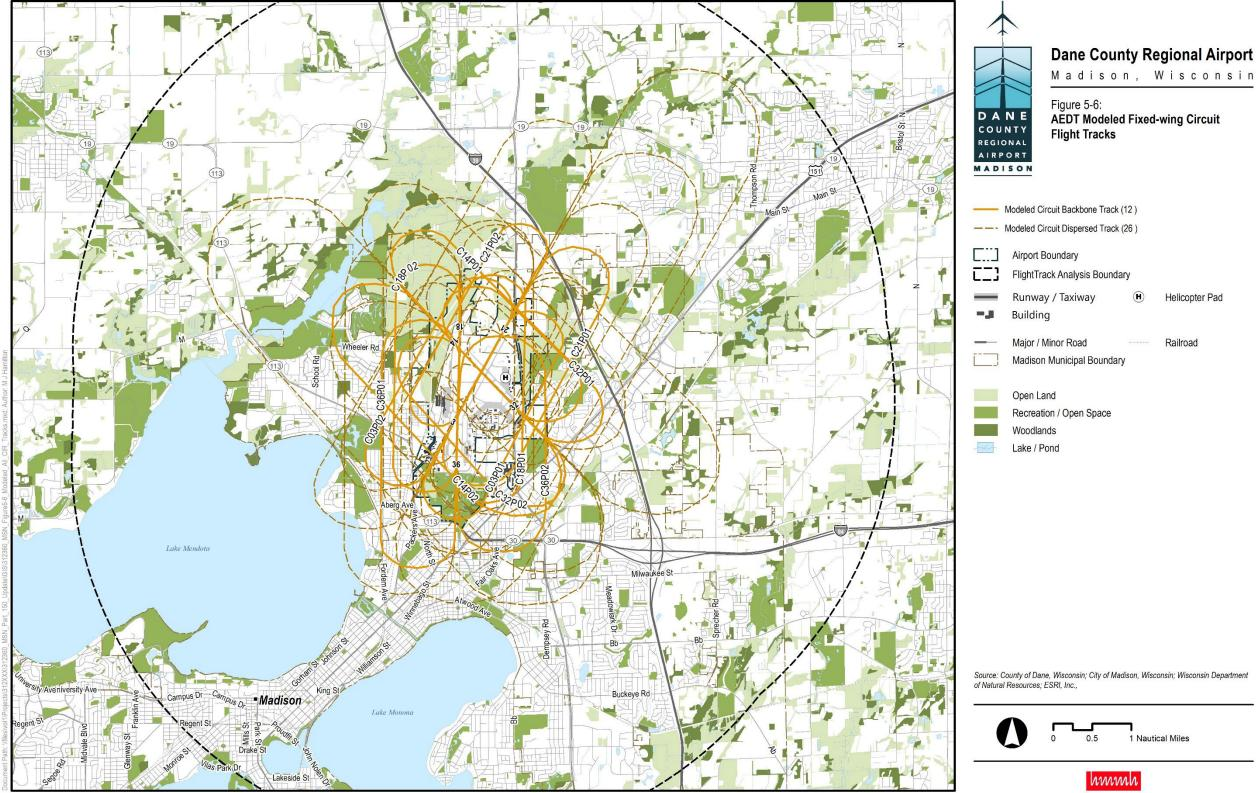
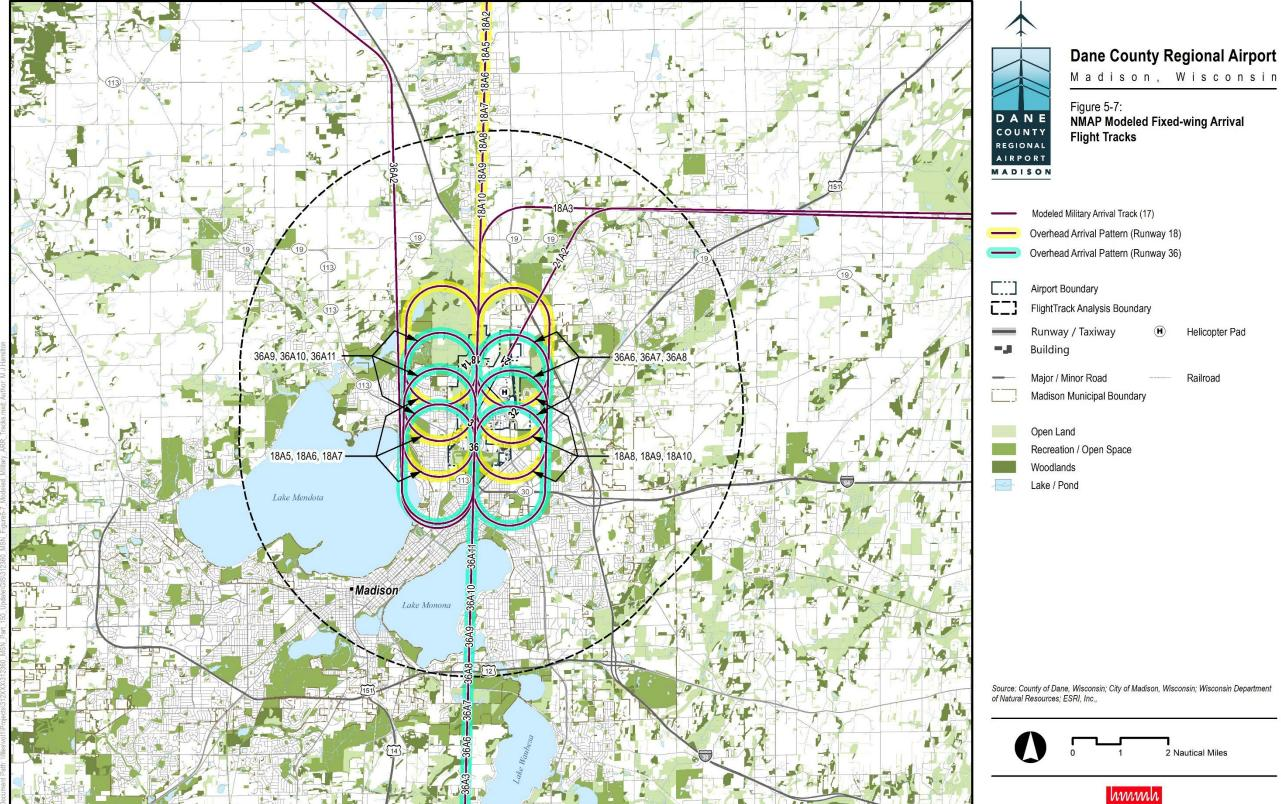








Figure 5-7. NMAP-Modeled Fixed-Wing Arrival Flight Tracks



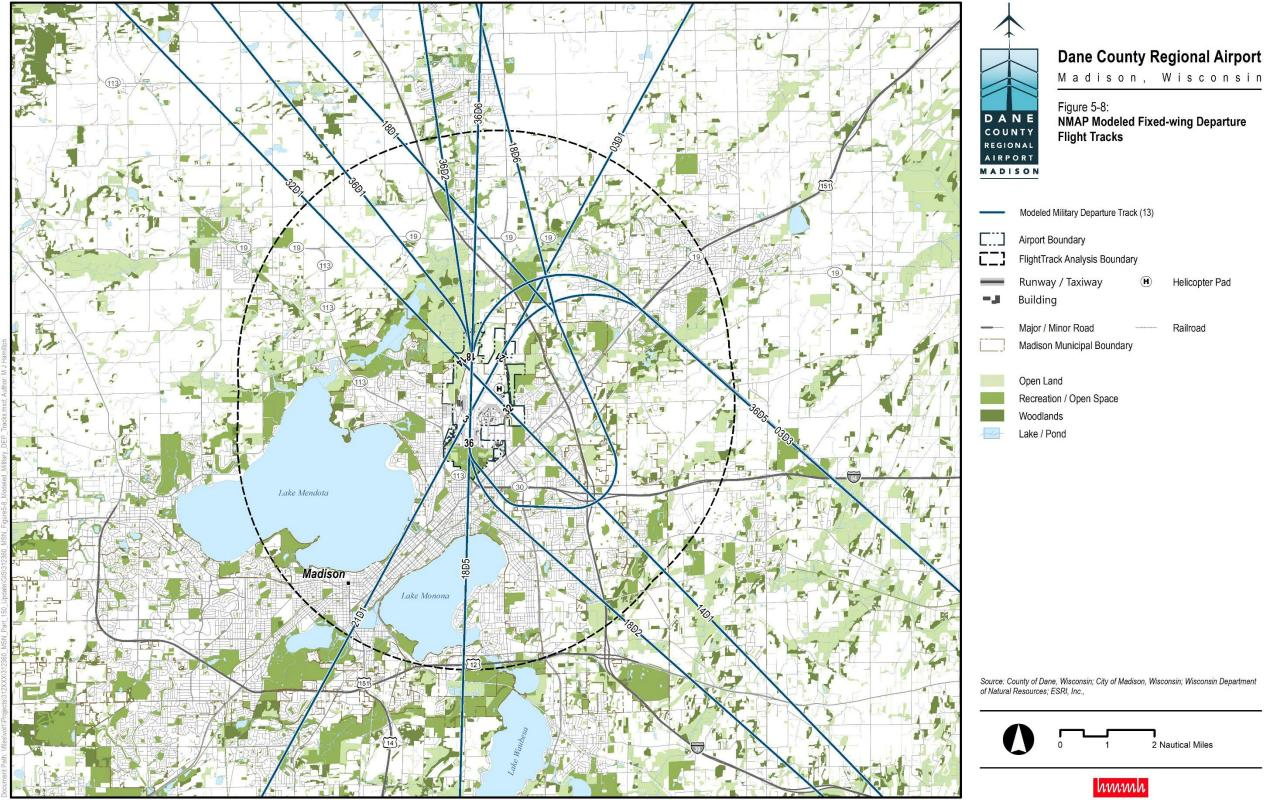




Dane County Regional Airport



Figure 5-8. NMAP-Modeled Fixed-Wing Departure Flight Tracks



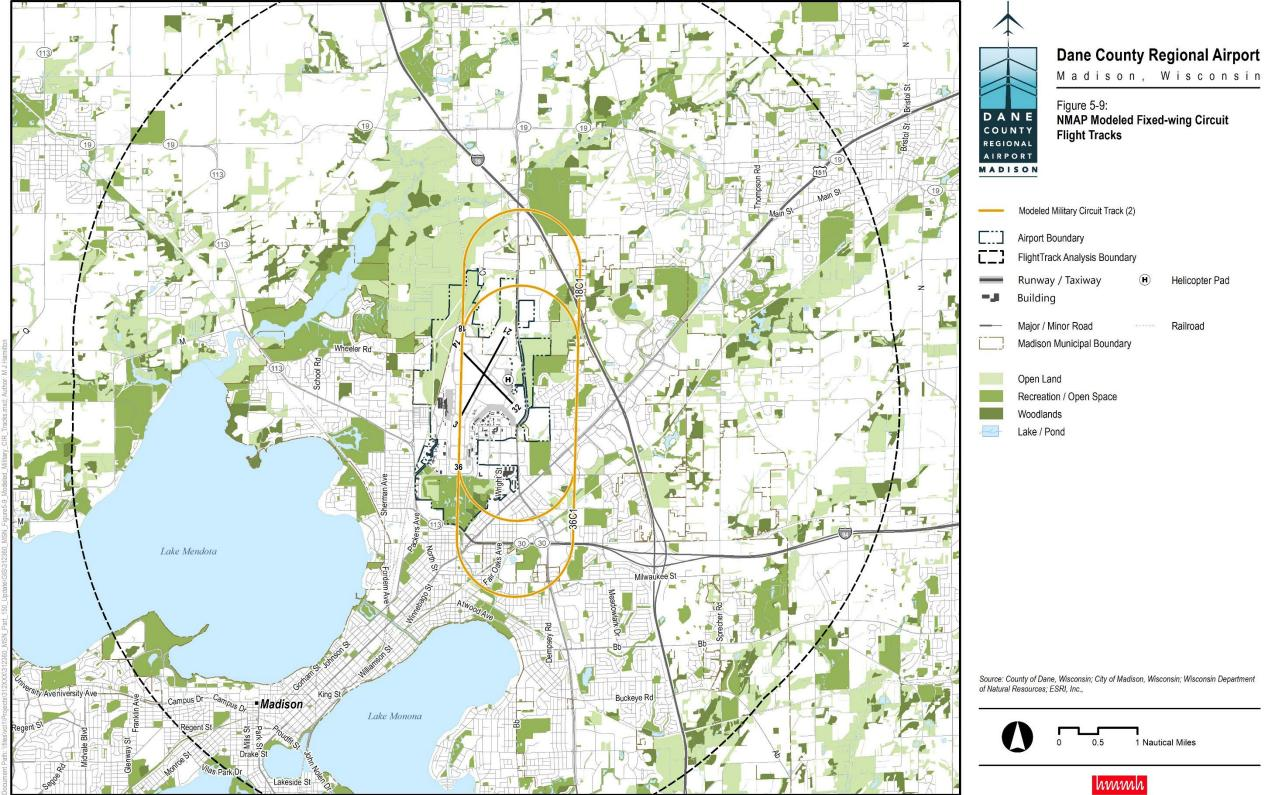




•	Modeled Military Departure Track	k (13)	
	Airport Boundary FlightTrack Analysis Boundary	1	
(Runway / Taxiway Building	H	Helicopter F
]	Major / Minor Road Madison Municipal Boundary		Railroad
	Open Land		
	Recreation / Open Space		
	Woodlands		
	Lake / Pond		



Figure 5-9. NMAP-Modeled Fixed-Wing Circuit Flight Tracks



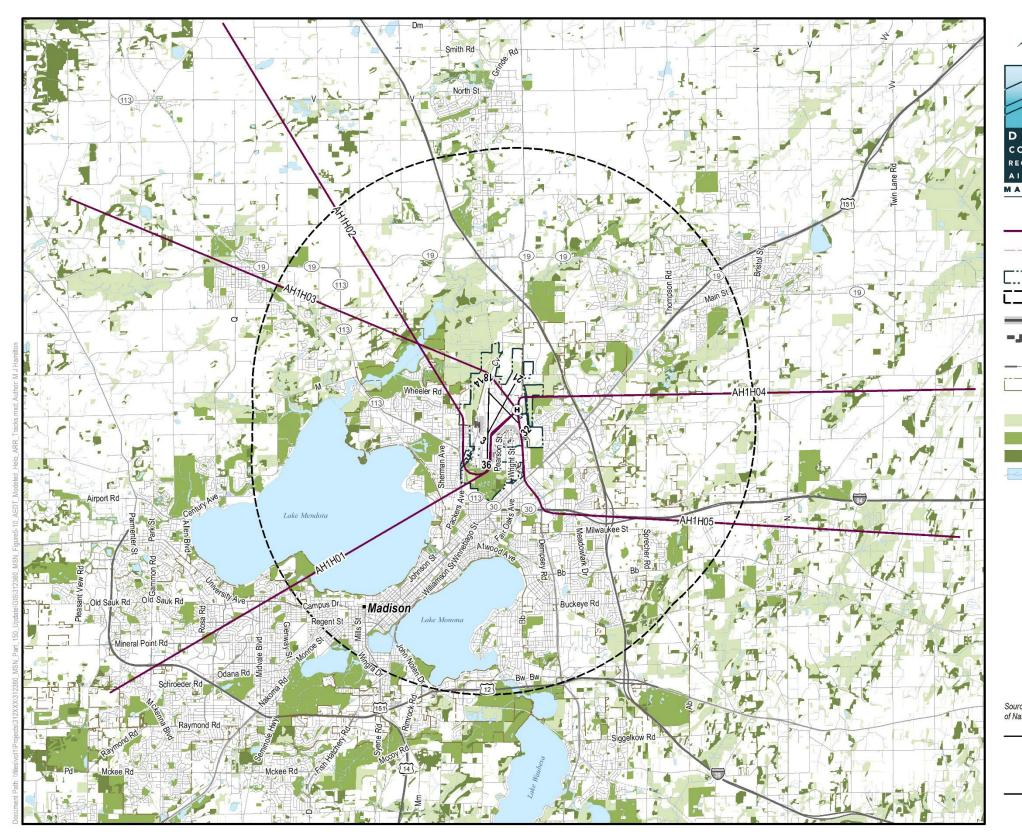




I	
H	Helicopter Pa
4,++++4,4	Railroad
	H



Figure 5-10. AEDT-Modeled Helicopter Arrival Flight Tracks







Dane County Regional Airport

Madison, Wisconsin

Figure 5-10: AEDT Modeled Helicopter Arrival Flight Tracks

_	Modeled Arrival Backbone Tra	acks (5)	
	Modeled Arrival Dispersed Tra	acks (0)	
) _]	Airport Boundary FlightTrack Analysis Bou	ndary	
	Runway / Taxiway Building	H	Helicopter Pad
	Major / Minor Road Madison Municipal Boun	dary	Railroad
	Open Land Recreation / Open Space	9	
	Woodlands		
2-	Lake / Pond		

Source: County of Dane, Wisconsin; City of Madison, Wisconsin; Wisconsin Department of Natural Resources; ESRI, Inc.,

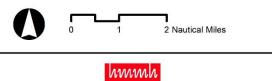
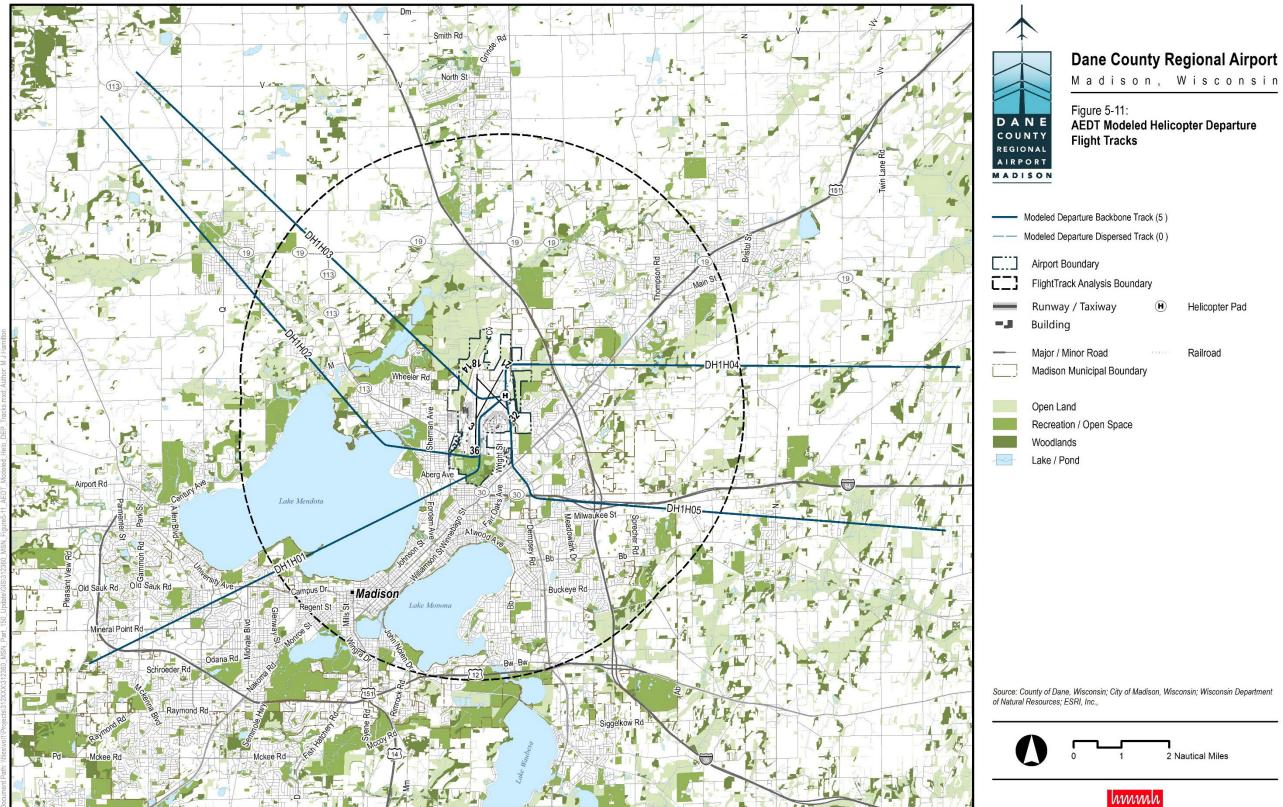




Figure 5-11. AEDT-Modeled Helicopter Departure Flight Tracks



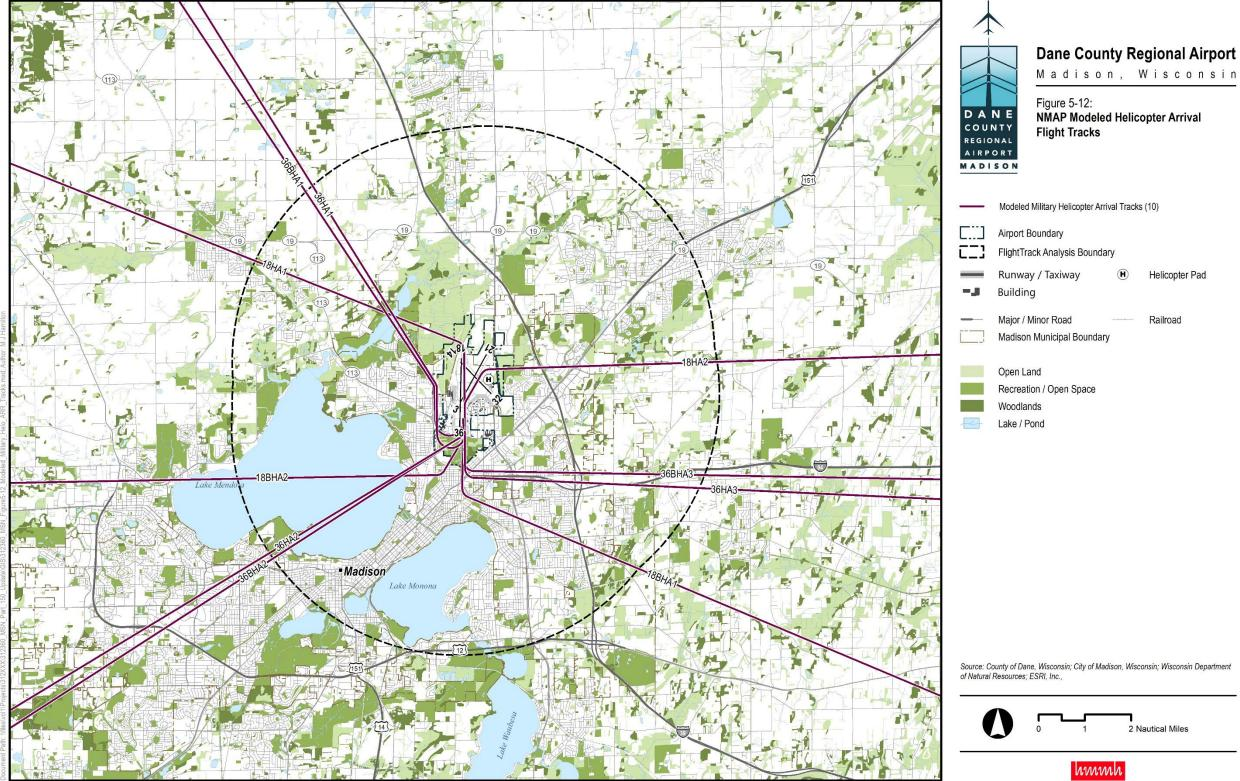


Dane County Regional Airport

-	Modeled Departure Backbone Tra	ack (5)	
	Modeled Departure Dispersed Tra	ack (0)	
ני ני	Airport Boundary FlightTrack Analysis Bounda	ıry	
	Runway / Taxiway Building	H	Helicopter Pac
	Major / Minor Road Madison Municipal Boundar	y	Railroad
	Open Land Recreation / Open Space Woodlands		



Figure 5-12. NMAP-Modeled Helicopter Arrival Flight Tracks







Dane County Regional Airport

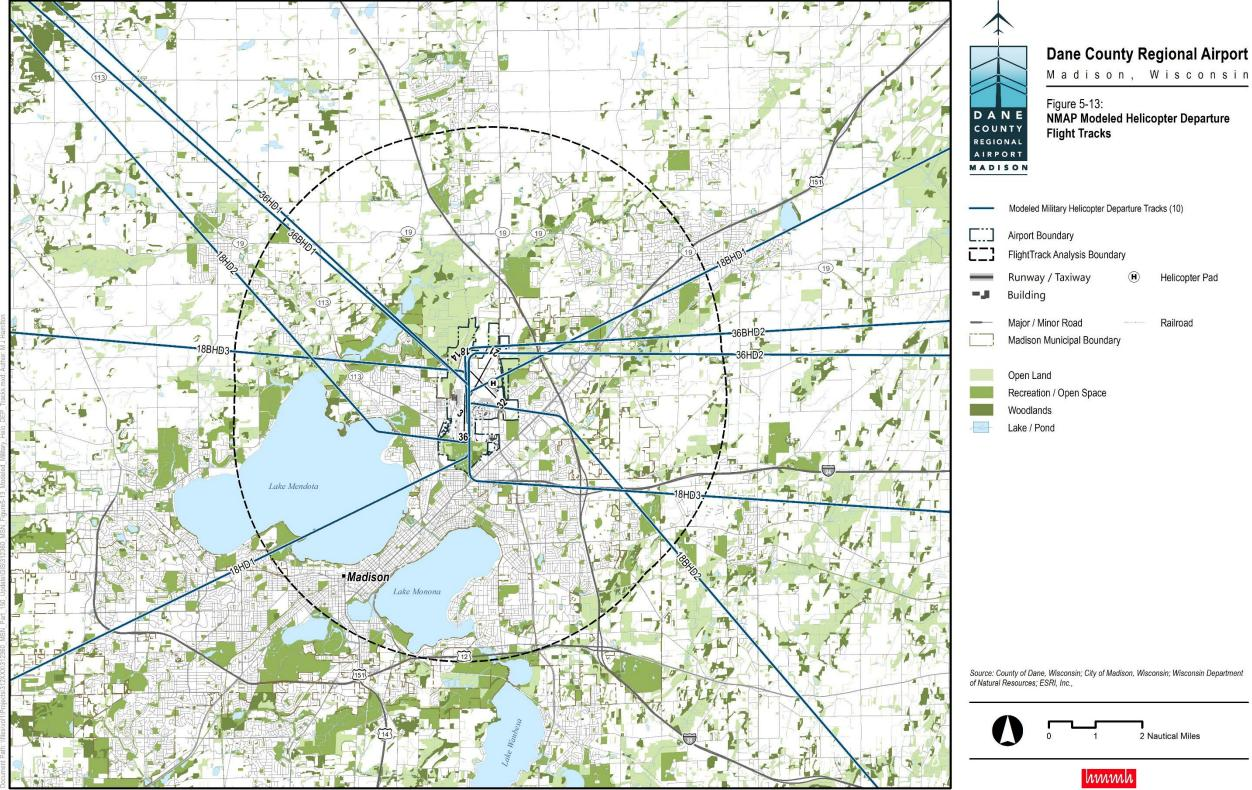


Modeled Military Helicopter Arrival Track	ks (10)

Airport Boundary		
FlightTrack Analysis Boun	dary	
Runway / Taxiway	H	Helico



Figure 5-13. NMAP-Modeled Helicopter Departure Flight Tracks







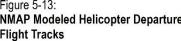
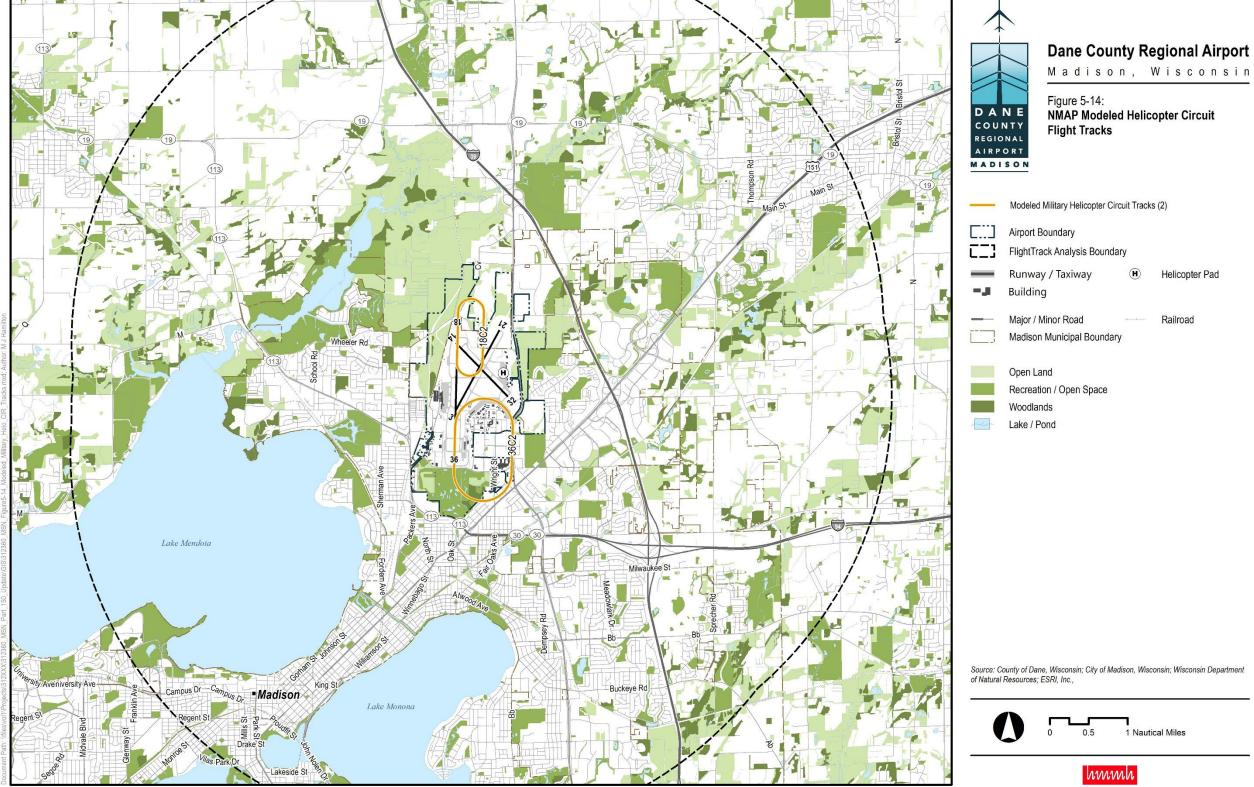





Figure 5-14. NMAP-Modeled Helicopter Circuit Flight Tracks





Dane County Regional Airport





5.7 Aircraft Engine Runup Operations

Maintenance runups are rarely performed at MSN for civilian operations and were not included as an AEDT input as they would have negligible effect on the size and/or location of the aircraft noise exposure contours included on the Noise Exposure Maps.

For military aircraft, pre-flight, post-flight, arm/disarm, and engine maintenance runups are included in the modeling for the Air and Army National Guard. Data for the NMAP modeling was based on the modeling from the USAF F-35 EIS including updates based on data provided by the Air and Army National Guard.

Table 5-15 summarizes the annual aircraft engine runup activity modeled for 2022 and 2027, respectively. The data include the annual number of each runup type, as well as the locations, and magnetic headings of the aircraft where runups are conducted. The location and aircraft heading given in the table are depicted on Figure 5-15.

Except for the C-26, annual runup activity changes between the existing and forecast years for military aircraft. With the F-16C aircraft, most maintenance runups are conducted in the hush house constructed as part of the current MSN Noise Compatibility Program. The hush house will not be used for the F-35A aircraft.



		Existing 2	2022	Foreca	st 2027			
Aircraft	Runup Description	Day (0700- 2200)	Night (0700- 2200)	L Day (0700- 2200)Night (0700- 2200)LocationLocation %Aircra Heading (degree)72200)2200)Flt. Line91% 31317Alert Pad9%317Arm Pad100%307Arm Pad100%307Arm Pad100%307Arm Pad100%307Arm Pad100%302Arm Pad100%300Flt. Line30%330Flt. Line30%330Flt. Line100%330Flt. Line100%340Flt. Line100%340Image: State of the state of th	Aircraft Heading (degree)			
	Proflight I	1 / 20	7			Flt. Line	91%	220
	Freingilt	1,405	/			Alert Pad	% Heading (degree) 91% 330 9% 330 100% 360 35% 270 65% 90 100% 360 30% 330 100% 360 100% 330 100% 330 100% 330 100% 330 100% 330 91% 330 91% 330 91% 330 91% 330 91% 330 91% 330 91% 330 91% 330 91% 330 91% 330 90% 270 100% 260 90% 270 10% 260 90% 270	
	Preflight Arm	$\begin{array}{c c c c c c c c c c c c c c c c c c c $			Arm Pad	100%	360	
	Proflight II		Hold 18	35%	270			
		1,405	/			Hold 36	65%	90
	Post Flight	1,443	42			Arm Pad	100%	360
	Interface Run	10	0			Flt. Line	30%	330
	Interface Run	10	0			Trim Pad	Location % Heading (degree) 91% 330 9% 330 9% 300 9% 300 100% 360 35% 270 65% 90 100% 360 30% 330 100% 360 100% 330 100% 330 100% 330 100% 330 100% 330 91% 330 91% 330 91% 330 100% 330 91% 330 91% 330 100% 330 100% 330 100% 330 100% 330 100% 330 100% 330 100% 330 100% 330 100% 330 100% 260 20% 270 </td	
	Interface Run - Engine Shop	7	0			Trim Pad	100%	180
F-16C	Interface Run II	3	0			Flt. Line	100%	330
	HH Interface Run I	15	0					
	HH Interface Run II	144	0				100%	360
	High Power Run	17	0					
	Low Power Run	19	0					
	High Power Run - Engine Shop	29	0			Hush House		
	Engine Shop, Leak Check	11	0					
	Interface Run - Engine Shop	25	0					
	Engine Shop	72	0					
	Preflight I			2 083	18	Flt. Line	91%	330
				2,005	10	Alert Pad	9%	330
F-35A	Proflight II			2 083	18	Hold 18	35%	270
				2,085	10	Hold 36	65%	90
	Post Flight			2,054	47	Alert Pad	100%	330
RC-26	Dro Elight	EO	2			C26 Pad 1	10%	260
KC-20	Ple Flight	50	5			C26 Pad 2	90%	270
C-26	Pre Flight	156	12	156	10	C26 Pad 1	10%	260
C-20	rie filgili	120	12	120	12	C26 Pad 2	90%	270
	Due Eliebt	700	200	1 400	10	Helipad 1	70%	260
UH-60A	Pre Flight	780	260	1,190	10	Helipad 2	30%	0

 Table 5-15. Modeled Engine Runup Activity for the Wisconsin Air and Army National Guard

 Source: Wisconsin Air and Army National Guard



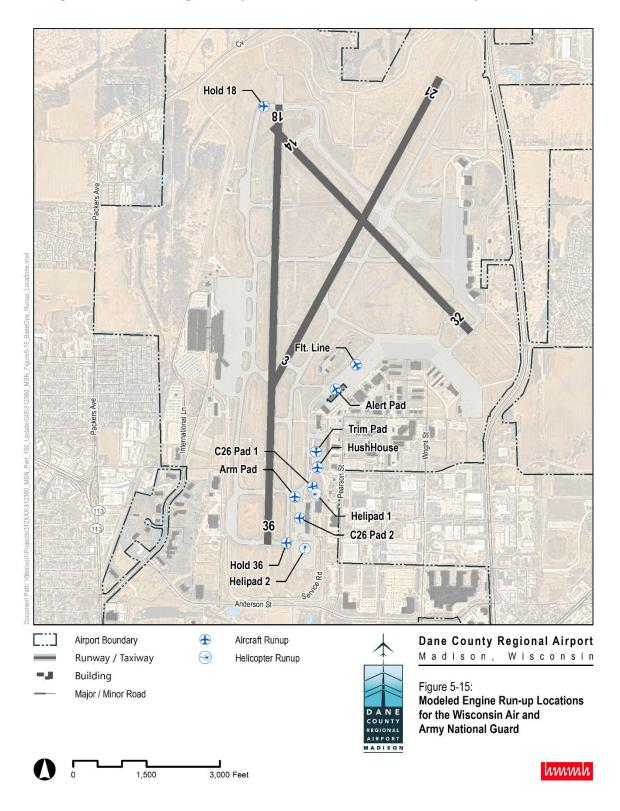


Figure 5-15. Modeled Engine Runup Locations for the Wisconsin Air and Army National Guard



5.8 Meteorological Data

The AEDT and NMAP have several settings that affect aircraft performance profiles and sound propagation based on meteorological data. Meteorological settings include 10-year average annual temperature, barometric pressure, and relative humidity at the Airport. NMAP used the AEDT default values for the study. The AEDT holds the following default values for annual average weather conditions at MSN and these values were used for all modeling:

- Temperature: 47.57° F
- Sea-level Pressure: 1016.43 millibars
- Relative Humidity: 71.59%
- Dew Point: 38.84° F
- Wind Speed: 6.34 Knots

5.9 Terrain Data

Terrain data describes the elevation of the ground surrounding the Airport and on airport property. The AEDT and NMAP use terrain data to adjust the aircraft-to-ground path length, to take into account locations where terrain variation relative to the airfield makes the ground closer to or farther from the aircraft relative to flat-earth conditions. The terrain data does not change the aircraft's but alters the vertical distance between the aircraft and a "receiver" on the ground. This affects assumptions about how noise propagates over ground. NMAP, additionally uses terrain elevation data to account for hill and valley effects, and land cover data to account for ground impedance effects on sound propagation.

The terrain data used in AEDT and NMAP were obtained from the United States Geological Survey (USGS) National Elevation Dataset with 1/3 arc second (approximately 33 feet) resolution covering the study area. The land cover data used in NMAP were obtained from the USGS National Land Cover Database (NLCD) 2019 data. Terrain data was utilized in conjunction with the terrain features of the AEDT and NMAP to generate the noise contours for the existing and future conditions.



6 2022 and 2027 Noise Exposure Maps

The fundamental elements of an NEM are the noise exposure contours representing 5-decibelincrement contours using the DNL metric for existing and forecast conditions (2022 and 2027, respectively), presented over land use maps depicting the airport layout, local land-use control jurisdictions, major land-use categories, discrete non-residential noise-sensitive sites, and other information required by Part 150.

This chapter presents the Dane County Regional Airport modeled aircraft noise exposure contours for calendar year 2022 (the existing condition) and 2027 (the five-year forecast condition) and the associated land use compatibility.

6.1 Noise Exposure Map Figures

Figure 6-1 and Figure 6-2 represent the formal NEMs as submitted herein for FAA acceptance as compliant with Part 150 pursuant to §150.21.²⁴ As noted in item IV.D of Part 150 Noise Exposure Maps Checklist, Part 150 requires that Noise Exposure Maps depict the 65, 70, and 75 DNL noise contours. The scale on these figures is 1 inch to 2,000 feet, which is the minimum scale as required by §A150.103(b)(1) of Part 150. The two figures contain all graphical elements that Part 150 requires on NEMs, with the exception of flight tracks, which Part 150 permits airports to submit in supplemental graphics (see Chapter 5, Section 5.6).

Figure 6-1 and Figure 6-2 present the NEM for existing (2022) and five-year forecast conditions (2027). These figures show the avigation easements locations. The forecast conditions NEM is overlaid on a base map that show generalized future land use based on City of Madison data.²⁵ Existing land use data is parcel based while future land use data is generalized. Figure 6-3 shows both sets of NEM contours on the existing condition land use base map for easy comparison between the existing and forecast contour sets.

cityofmadison.opendata.arcgis.com/datasets/cityofmadison::generalized-future-land-use/explore?location=43.088624%2C-89.370300%2C11.67

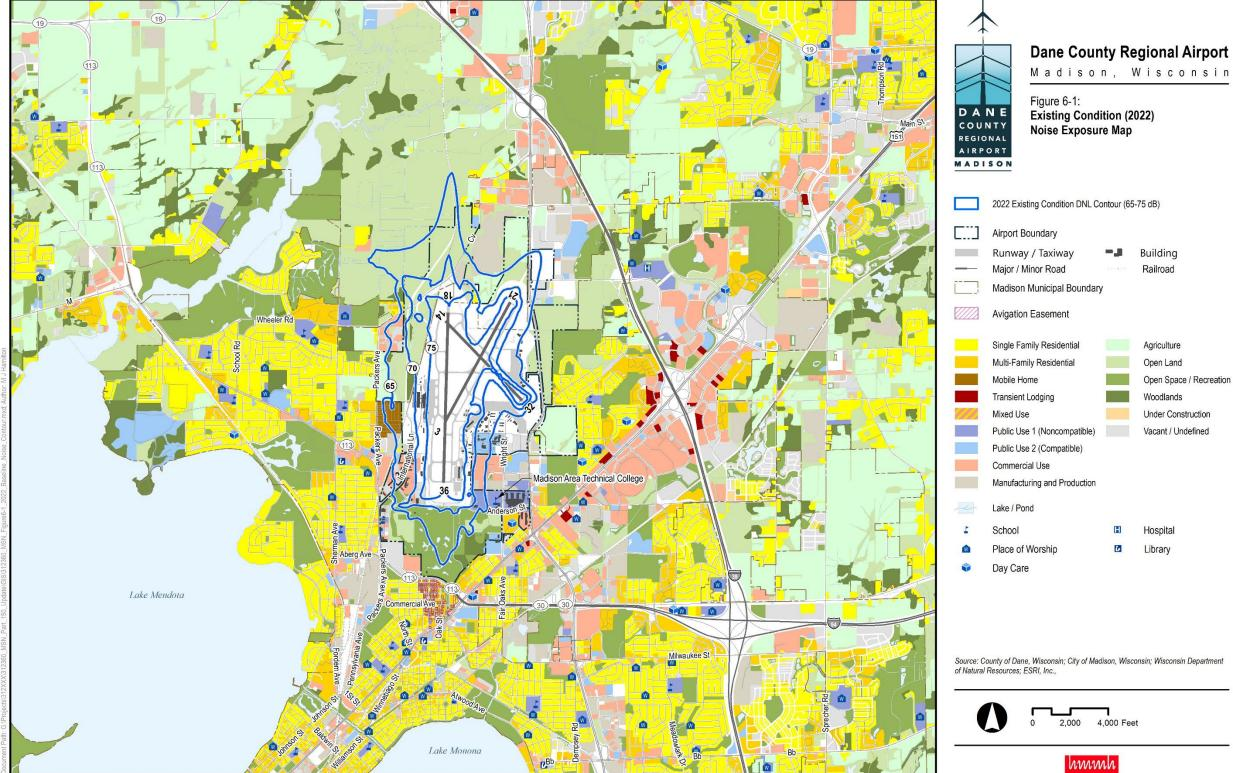


²⁴ Large-scale versions of these figures showing the Official Noise Exposure Maps, Figures 6-1 and 6-2, and the full extent of the study area can be found in the back pocket of this document in print.

²⁵ Data source: City of Madison Generalized Future Land Use, last updated September 7, 2017. https://data-



Figure 6-1. Existing Condition (2022) Noise Exposure Map



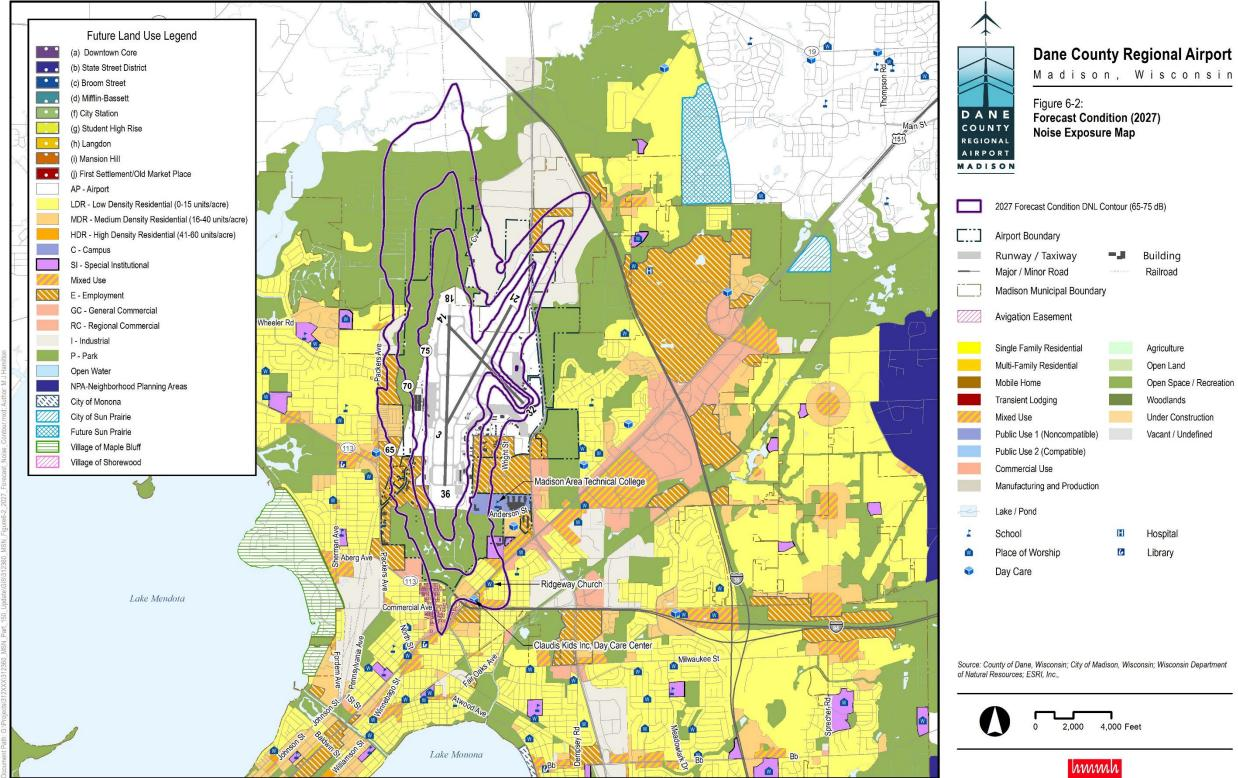


Dane County Regional Airport

irport Boundary		
Runway / Taxiway	- 8	Building
lajor / Minor Road	11110.00	Railroad
Aadison Municipal Boundary	1	
vigation Easement		
ingle Family Residential		Agriculture
Iulti-Family Residential		Open Land
lobile Home		Open Space / Recreation
ransient Lodging		Woodlands
fixed Use		Under Construction
Public Use 1 (Noncompatible)		Vacant / Undefined
Public Use 2 (Compatible)		
commercial Use		
Ianufacturing and Production		
ake / Pond		
School		Hospital
Place of Worship	Ŀ	Library
Day Care		



Figure 6-2. Future Condition (2027) Noise Exposure Map

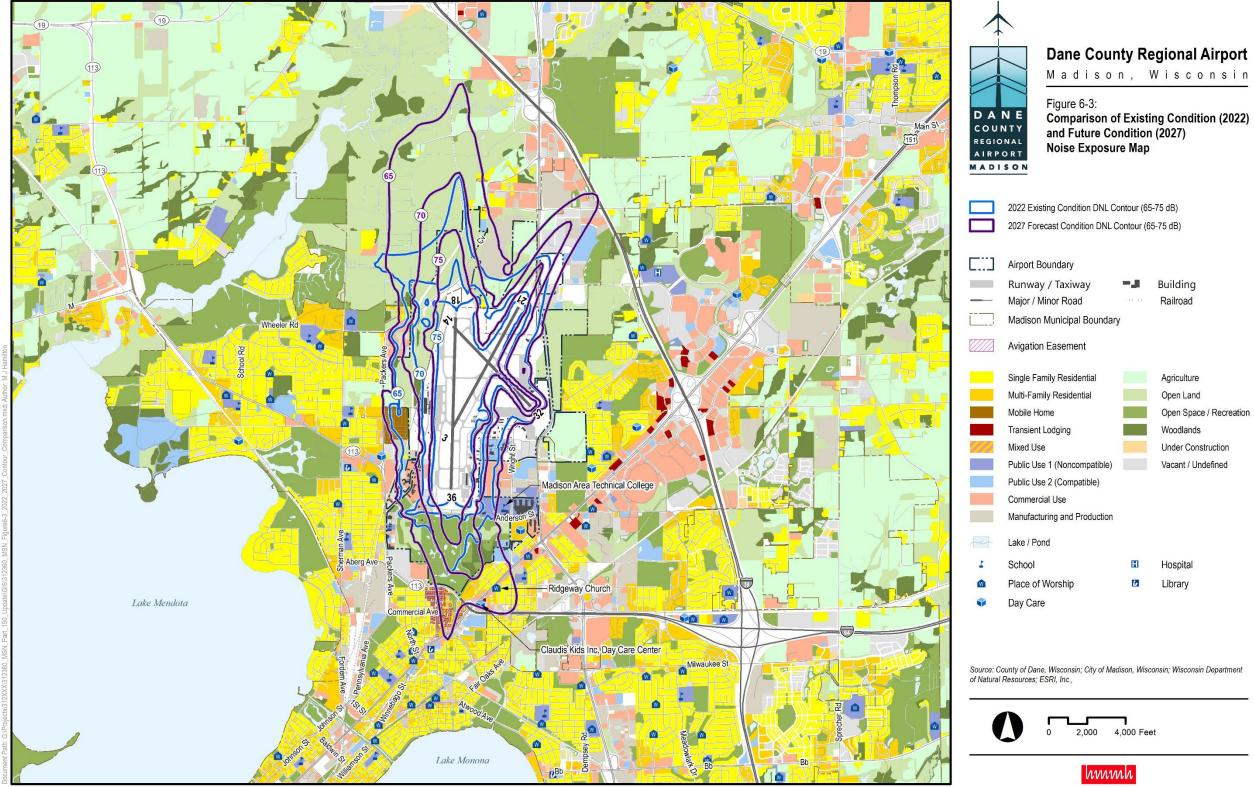






Airport Boundary		
Runway / Taxiway	- 4	Building
Major / Minor Road	$=+1.0, \ldots + \ldots$	Railroad
Madison Municipal Boundary		
Avigation Easement		
Single Family Residential		Agriculture
Multi-Family Residential		Open Land
Mobile Home		Open Space / Recreation
Transient Lodging		Woodlands
Mixed Use		Under Construction
Public Use 1 (Noncompatible)		Vacant / Undefined
Public Use 2 (Compatible)		
Commercial Use		
Manufacturing and Production		
Lake / Pond		
School		Hospital
Place of Worship	Ŀ	Library
Day Care		





hmmh



Airport Boundary		
Runway / Taxiway	- 4	Building
Major / Minor Road		Railroad
Madison Municipal Boundary		
Avigation Easement		
Single Family Residential		Agriculture
Multi-Family Residential		Open Land
Mobile Home		Open Space / Recreation
Transient Lodging		Woodlands
Mixed Use		Under Construction
Public Use 1 (Noncompatible)		Vacant / Undefined
Public Use 2 (Compatible)		
Commercial Use		
Manufacturing and Production		
Lake / Pond		
School		Hospital
Place of Worship	L	Library
Day Care		



6.2 Land Use Compatibility within the 2022 and 2027 Noise Exposure Maps

As required under Part 150, Table 6-1 and Table 6-2 provide a land use compatibility analysis, including estimations of the population and housing units and identification of noise sensitive parcels exposed to DNL greater than 65 dB. The land use analysis shows that 1,250 residential units and four noise-sensitive parcels are potentially incompatible with noise from MSN aircraft operations under the 2027 forecast condition. The FAA considers all land uses compatible that are exposed to DNL less than 65.

The 65 DNL contour in both the existing and forecast conditions is located entirely within the geographic limits of Dane County, WI. Figure 6-4 displays the areas of existing and forecast noise exposure more closely in four distinct inset maps. The land uses in each are identified as follows:

- The area shown in Inset 1 of Figure 6-4 that is within both the existing and forecast conditions 65 DNL contours is mostly open land and agricultural uses. There are several single-family residential parcels within the forecast conditions 65 DNL contour near Hoepker Road and Buckley Road that are not within the existing conditions 65 DNL contour. There is also a small single-family residential area on Messerschmidt Road just northeast of Runway 18 within both the existing and forecast conditions 70 DNL contours. The residential area on the lower left corner of Inset 1 is shown at a larger scale in Inset 3.
- Inset 2 of Figure 6-4 shows that the existing conditions 65 DNL contour does not extend off airport property to the south of Runway 36. The forecast conditions 65 DNL contour encompasses an area of mostly single and multi-family residential parcels surrounding the Highway 30/U.S. 151 interchange, including apartment complexes to the north of the interchange. Dane County has acquired avigation easements for many of the single-family parcels in this area making them compatible with aircraft noise per FAA guidelines. Other noncompatible land uses within that contour include a church, a day care center, and a motel (transient lodging), all along U.S. 151. The forecast conditions contour also includes some commercial, manufacturing, and public use land to the east of the interchange. The area to the east of Runway 18/36 within both the existing and forecast conditions 65 DNL contours is mainly commercial and manufacturing s, but a portion of Madison Area Technical College also falls within the 65 DNL contour.
- Inset 3 is an enlargement of a neighborhood of single and multi-family residential parcels west of Runway 14 by Dennis Drive that is partially within the 65 DNL contour under both the existing and forecast conditions.
- Inset 4 shows the area to the west of the end of Runway 3. There is a mobile home neighborhood east of Packers Ave and a single-family residential parcel on Darwin Road within both the existing and forecast conditions 65 DNL contours. A larger portion of the neighborhood is within the forecast conditions contour than within the existing conditions contour. Other land uses in this area are compatible public use and manufacturing.



Source: HIVIMH, 2022										
			Pc	opulation (Census 20	20		Housing	g Units	
Contour	Contour Area (Acres)			Total Compatible ¹		Total		Compatible ¹		
Interval	2022	2027	2022	2027	2022	2027	2022	2027	2022	2027
65-70 DNL	1,070.54	1,823.31	503	2,424	0	276	225	1,227	0	151
70-75 DNL	534.13	935.53	12	57	0	0	3	23	0	0
>75 DNL	626.02	971.30	0	0	0	0	0	0	0	0
Total 515 2,481 0 276 228 1,250 0 151										
¹ Land use dee	emed compati	ible due to D	ane County	acquisitior	of avigation	on easemer	its.			

Table 6-1. Existing 2022 and Forecast 2027 Land Use Compatibility

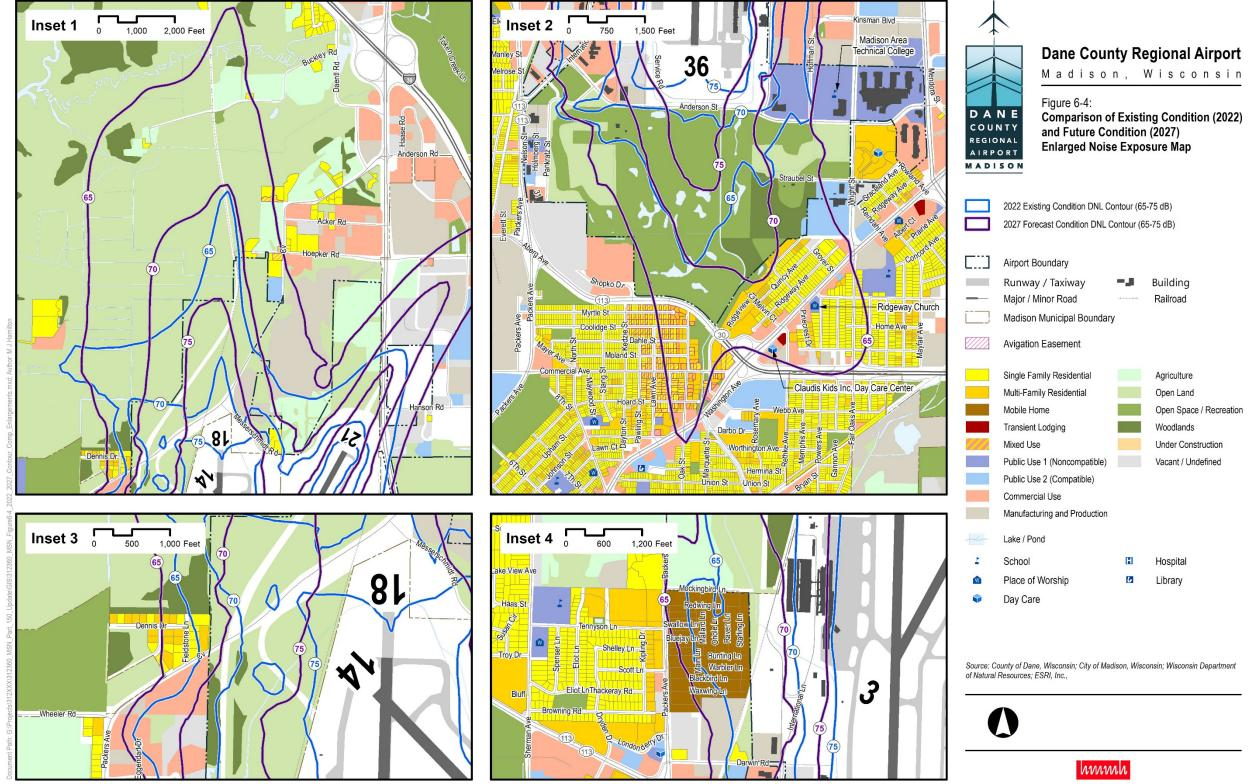
Table 6-2. Existing 2022 and Forecast 2027 Noise Sensitive Sites

Contour	Sch	ool		e of ship	Day Care		Transient Lodging	
Interval	2022	2027	2022	2027	2022	2027	2022	2027
65-70 DNL	0	0	0	1	0	1	0	1
70-75 DNL	1	1	0	0	0	0	0	0
>75 DNL	0	0	0	0	0	0	0	0
Total	1	1	0	1	0	1	0	1

Source: HMMH, 2022

Table 6-2 includes four identified noise-sensitive sites within the 65 DNL contours:

- 1. School: *Madison Area Technical College* at 1701 Wright St, Madison, WI 53704
- 2. Place of Worship: *Ridgeway Church* at 3245 E Washington Ave, Madison, WI 53704
- 3. Day Care: Claudi's Kids Inc-Day Care Center at 3131 E Washington Ave, Madison, WI 53704
- 4. Transient Lodging: Spence Motel at 3575 E Washington Ave, Madison, WI 53704



	Hospital
6	Library



7 Stakeholder Engagement

One of the opportunities afforded by an update to the MSN Part 150, including the NEM, is stakeholder engagement. This chapter describes outreach efforts conducted throughout the development of the NEM to engage airport stakeholders. Stakeholders and those interested in aircraft noise compatibility planning were afforded an ongoing opportunity to learn about the Study and provide comments. This occurred through various mechanisms, including a TAC, a project website, project newsletters, public draft documents, public open houses, and a 30-day public comment period. The County formed a TAC to ensure the key stakeholders remained engaged in the process and to efficiently keep them apprised of the progress and results.

7.1 Technical Advisory Committee

Part 150 studies benefit from the creation and participation of a TAC. Representatives invited to serve on the TAC represent their respective groups and/or constituencies. The TAC has brought a broad range of stakeholder perspectives to the Study. TAC members participate in regular meetings, distribute information about the Study to their constituencies/ organizations, and review technical components of the Study. The TAC's role is advisory in nature; members do not have decision-making authority over elements of the Study. That is, the TAC may offer opinions, advice, and guidance to the Study, but MSN retained the sole discretion to accept or reject the TAC recommendations in accordance with 14 CFR Part 150.

TAC membership includes:

- MSN staff
- WBOA staff
- FAA Airport District Office (ADO)
- FAA air traffic control tower (ATCT)
- 115th Fighter Wing of the WIANG
- 64th Troop Command of the WIARNG
- Airport tenants, users, and operators
- Local land use jurisdictions

Table 7-1 provides the list of member organizations that were invited to participate on the TAC. On the regulations governing the stakeholder consultation portions of the Part 150 process are found at 14 CFR 150.21 (b) and 14 CFR 150.105(a). While a TAC is not specifically described in Part 150, the Dane County Regional Airport and WBOA created a TAC as part of this Part 150 study in an effort to provide robust outreach and feedback related to all aspects of the study. Not all member organizations invited to the TAC chose to send a representative, but a broad range of representatives took part, and all members were invited to each meeting whether or not they attended previous meetings.



Table 7-1. Member Organizations on the Technical Advisory Committee

Source: HMMH

States, Public Agencies or Planning Agencies	FAA Regional Officials	Regular Aeronautical Users of the Airport
 Dane County Regional Airport Dane County Department of	 FAA Airport Traffic Control	 115th Fighter Wing of the
Planning and Development City of Madison Planning	Tower (ATCT) Great Lakes Regional Airports	Wisconsin Air National Guard Wisconsin Army National
Division Township of Burke*	District Office (ADO)	Guard Delta Airlines Wisconsin Aviation

MSN scheduled TAC meetings for which the Study Team served as meeting facilitators, presented information, and engaged the members in appropriate discussions to assist in the validation of the collected information. Major topics discussed at each of the TAC meetings are presented in Table 7-2. Slides from TAC meeting presentations and the meeting summaries are provided in Appendix D-1.

Table 7-2. Meeting Topics of the Technical Advisory Committee Source: HMMH, 2022

TAC	Date	Topics Covered	
Meeting #			
1	4/26/2022	Overview of the Part 150 process, the TAC, and roles and responsibilities	
2	7/26/2022	Operations forecast development, noise model inputs, military noise modeling, land use, NCP review	
3	10/18/2022	Final noise model inputs, preliminary draft noise exposure maps, existing NCP review, public workshop	

7.2 Public Open Houses

Members of the public were given opportunities to follow the Study's progress and provide input. The public was encouraged to stay abreast of progress by visiting the Study website at https://www.msnairport.com/about/ecomentality/Part-150-Study, reviewing the project newsletters, participating in the public open houses, and submitting comments on the Study.

The Study Team members as well as MSN and Wisconsin Bureau of Aeronautics (WBOA) staff served as facilitators at various stations at the public open houses to discuss the project and answer questions from the public. The first public open house was held at the beginning of the study to introduce the Part 150 process and schedule. The second was held during the public comment period for this NEM document and presented information on the aviation forecast, with a focus on the resulting noise exposure contours and land use compatibility. The public open house events are summarized in Table 7-3. All open house materials are provided in Appendix D-1.

The County shared the public open house information with TAC members and elected officials to share with their constituencies. Additionally, for the first public open house, the County posted notices to the Study website and social media accounts on the Dane County Regional Airport Facebook at @MSNAirport and Twitter at @MSN_Airport. To announce the second open house, the County posted to the Study website, released a newsletter, and also sent out a postcard. The airport sent postcards to over 9,600 residences in communities immediately surrounding the airport. The postcard contained information about the open house, as well as a QR code that linked to the Part 150 website and a digital copy of the draft Noise Exposure Map report for review. Copies of the postcard were also available as handouts at Public Open House 2.



Table 7-3. Public Meetings

Source: HMMH, 2022

Meeting	Date	Topics Covered
Open House #1	4/26/2022	Open House provided overview of the Part 150 process, the TAC, noise
		metrics, and roles and responsibilities of all interested stakeholders
Open House #2	11/14/2022	Public workshop to present the results of the Part 150 Update and the draft
(NEM Results)		NEM Report prior to submittal to the FAA

7.3 Public Review and Comment on the Draft NEM Report

MSN provided the draft NEM document for public review and comment from November 11, 2022 through December 12, 2022. An electronic version of the full draft NEM document was posted on the Study website for the public review period at https://www.msnairport.com/about/ecomentality/Part-150-Study. A hard copy (printed paper edition) of the draft NEM document was available for public review at the following locations:

- At the MSN offices, 4000 International Lane, Madison, WI 53704, during normal business hours
- Madison Public Library Lakeview, 2845 North Sherman Avenue, Madison, WI 53704

The draft NEM document was the primary topic of the second public open house, held on November 14, 2022. The open house and draft NEM document availability and comment period were publicized through the Study website, a newsletter, a postcard, and the TAC membership.

Public comments can be submitted in writing at the public open house or through the project email address (<u>part150study@msnairport.com</u>) anytime throughout the project duration. The final NEM includes all public comments received prior to the close of the public comment period for the NEM document.

See Appendix D-2 for public comments received on the MSN 2022 Draft NEM. The Airport received thirty-four (34) comments since the beginning of the study through the closing of the 30-day comment period on December 12, 2022.

Table 7-4 lists, and provides summary descriptions of, the ten most frequent categories of comments received prior to the closing of the 30-day public comment period on December 12, 2022. In descending order from most to least frequent, these ten categories account for approximately 90 percent of comments received; the remaining comments fall into dispersed categories. Appendix D-2 presents a table that list all the comments received and provides a response for each comment. Scanned copies of each of the written comments received are also contained in Appendix D-2.

Source: Dane County and HMMH, 2022		
Comment Category	Description	
Insufficient DNL	The FAA-required DNL as a metric to assess aircraft noise exposure	
Noise Abatement/Mitigation	Potential noise compatibility measures to consider	
Children's Learning	Effects of MSN aircraft operations on children's learning	
Public Meetings	Location, dates and times of open houses	
EIS/F-35A Basing Decision	Environmental Impact Statement and/or decision to base the F-35A at the Airport	
Environmental Justice	Effects of MSN aircraft operations on disadvantaged communities	
Part 150	The FAA regulation for Airport Noise Compatibility Planning (14 CFR Part 150)	
Noise Monitors	Use of noise monitors/flight tracking system	
Noise Modeling	Noise modeling assumptions	
Health Effects	Effects of MSN aircraft operations on public health	

Table 7-4. Top Ten Most Frequent Public Comments Received



The following items were entered into the table for each comment:

- First and last name (and title, if applicable)
- Affiliation/organization, if applicable
- Address (city only)
- The medium in which the comment originated Comment Form, electronic mail, letter
- Comment identification number (including sub-identification number for comments addressing multiple topics)
- Comment topic (general categories addressed in each comment)
- Verbatim transcription each comment, broken down into separate topics, where multiple topic categories were addressed
- Response to each comment topic raised

All comments were entered verbatim, as accurately as feasible for handwritten comments. Typographical or grammatical errors were not corrected. As review of the table in Appendix D-2 indicates, the comments largely identified noise issues of concern and/or suggested noise compatibility measures to consider in the Noise Compatibility Program phase of the study. None of the comments raised issues that required revision of the MSN 2022 Draft NEM.

7.4 Project Newsletters

The Study Team prepared two newsletters. The first newsletter introduced the study and summarized the first public open house. The second newsletter summarized the NEM results and publicized the second public open house. The newsletters were posted to the study website. Copies of the newsletters are provided in Appendix D-1.

7.5 Project Website

The MSN Part 150 Study website is found at <u>https://www.msnairport.com/about/ecomentality/Part-150-Study</u>. All Study-related information and resources are posted on this site.

